
(
Class_	F627
Book_	Pefe
Copyrig	ht Nº
	OPYRIGHT DEPOSIT

.



MEMENTOS OF PIONEER DAYS.

•

.

*

THE

PIONEER HISTORY

OF

POCAHONTAS COUNTY, IOWA,

FROM THE TIME OF ITS EARLIEST SETTLEMENT TO THE PRESENT TIME, IN

THREE PERIODS:

 I. 1855-1869, PERIOD OF EARLY SETTLEMENT BY THE PIONEERS.
 II. 1870-1882, PERIOD OF ORGANIZATION AND EARLY RAILWAY. CONSTRUCTION.
 III. 1883-1904, PERIOD OF GROWTH AND DEVELOPMENT.

INCLUDING

THE COMPLETE HISTORY OF EACH TOWNSHIP, TOWN AND IMPORTANT BUSINESS ENTERPRISE; BIOGRAPHICAL SKETCHES OF THE LEADING CITIZENS; AND AN INTERESTING OUTLINE OF THE

EARLY HISTORY OF IOWA.

BY

ROBERT E FLICKINGER, A. B., B. D.

Pastor of the Presbyterian church, Fonda, 1886-1902.

AND PUBLISHED BY

GEORGE SANBORN

Editor and proprietor of the Fonda Times, 1879-1900.

PROFUSELY ILLUSTRATED WITH MAPS, VIEWS AND THE POR-TRAITS OF OVER 450 PERSONS.

> Fonda, Iowa, THE TIMES PRINT, 1904.



F627 P6 F6

Entered according to act of Congress in the year 1898 and in 1904 by GEORGE SANBORN

in the office of the Librarian of Congress, at Washington, D.C.

「「「」」

· 2 / 12 - 5

and a second second

1 diagram



GEORGE SANBORN.

Member of Co. E., 4th Wis. Inf. and Cav. January 1, 1861 to June 19, 1866; Editor and Proprietor of the Pocahontas, now Fonda, Times from November 1, 1879 to January 1, 1901.



REV. ROBERT E. FLICKINGER.

Pastor of the Presbyterian Church, Fonda, Oct. 1, 1886 to July 6, 1902; Stated Clerk and Treasurer of the Presbytery of Fort Dodge, July 1, 1892 to 1904; Moderator of the Presbyterian Synod of Iowa, 1901–02; Director of the Iowa State Temperance Alliance for the 10th Congressional District, 1890–94; Secretary of the Pocahontas County Temperance Alliance, 1888–1902; Secretary of the Fonda Bible Society, 1889–1904; Trustee of Buena Vista College and of the Presbytery of Fort Dodge; Organizer in 1901 of the movement to secure a reasonable time limit to consent petitions under the Mulct law of Iowa.

THIS VOLUME

\mathbf{IS}

RESPECTFULLY

Dedicated to the memory Of the hardy PIONEERS, who, coming from England, Ireland, Scotland, Canada, Nor way, Sweden, Denmark, Germany, Bohemia and other countries or eastern States, patiently and heroically endured the privations and hardships, Incident to dwelling in humble CABINS, far out on the frontier, while They converted the wild prairies into fertile fields, planted groves, established schools, BETTER HOMES AND CHURCHES; and thus Laid the foundation of the progressive civilization that is Now enjoyed by the happy and prosperous people of POCAHONTAS COUNTY, IOWA.

The busiest life is but A chisel stroke of the Omnipotent; A chisel stroke of the Omnipotent; Enough for thee to make the little stroke; The Sculptor's eye is on the final touch. Have faith and wait, and waiting know this much, If error be not mightier than the truth, And wrong than right, and hell than heaven, then truth And right and heaven shall win; else God wills not To have them win. It must be the Omnipotent will yet demonstrate His Omnipotence, when once His will has stamped Its die upon the page of history, —T. NIELD.

 $\frac{1}{2}$

-T. NIELD.

PREFACE.

We will not wait until your heart shall cease To throb with human hopes and cares and fears,
Before we wish you all the joys of peace And happiness, to crown your ripening years;
No! While your heart is warm, and beats with ours, We bring our love, our friendship and our flowers. —MRS. MCVEAN ADAMS,



HE author, after passing through a couple of periods of illness from which recovery seemed doubtful, has lived to see the completion of the Pioneer History of Pocahontas County, while a number, some of whom were valuable helpers in the preparation of this work at the beginning, have completed the period of their earthly existence and passed to the enjoyment of their eternal reward. The preparation and publication of this volume have required many times the time, expense anticipated, when it was undertaken. That which was as a pleasurable and useful employment for spare moments in

labor and expense anticipated, when it was undertaken. That which was undertaken as a pleasurable and useful employment for spare moments in pastoral and presbyterial work, has detained him as a resident of the county two years after the close of a delightful and honored pastorate of sixteen years at Fonda. But if the task has been long—a severe test to the author's patience, perseverance and power of endurance—the opportunity of placing so many of his fellow travelers through this world in a pretty historic setting has been greatly appreciated, and the work has constantly enlisted his best endeavor to make it a complete and worthy tribute of loving affection, to the memory of the hardy pioneers of Pocahontas county.

Things That Endure.

It is delightful to have an opportunity of doing something in this world that will endure longer than our short and uncertain lives. All have the longing desire to be kindly remembered. "If we work upon marble," said Webster, "it will perish; if we work upon brass, time will efface it; if we rear temples, they will crumble into dust; but if we work upon immortal minds, if we imbue them with principles—with the just fear of God and love of our fellow men—we engrave on those tablets something that will brighten all eternity." Some things quite evanescent, may yet leave an enduring impression. A rose has but a brief existence and yet it may leave a touch of beauty on the hearts of those who behold it. Charles Kingsley wrote, "Never lose an opportunity of saying anything beautiful. Welcome beauty in every fair face, every fair sky and every fair flower; thank Him for it, who is the fountain of all loveliness; and enjoy it as a feast, a cup of blessing." Sometimes the most transient things leave touches of beauty on the lives of others, or put inspirations toward sweeter and better living into their hearts.

VIII PIONEER HISTORY OF POCAHONTAS COUNTY, IOWA.

It is possible to live so that many things we do shall last. In the sphere of unseen things, results are rated not according to dollars but moral values. There is no immortality to vanity and self-seeking. Only that which is in-spired by love for others and is calculated to make the world better will endure. It ought to be one of the deepest longings of every heart to leave in this world something that will last and continue a source of comfort and blessing to others. Good and great thoughts are immortal. They can no more be buried than they can be burned or hanged. They are not affected by time, but are as fresh today as when they were uttered or expressed. George Eliott very truthfully writes,

Oh, may I join the choir invisible,

Of those immortal dead, who live again

In minds made better by their presence; live

In pulses stirred to generosity,

In deeds of daring rectitude,

In thoughts sublime that pierce the night like stars,

And by their mild persistence urge man's search

To vaster issues; so to live is heaven.

Nearly every schoolboy knows the familiar lines that tell of the immortality of kind words.

"Kind words can never die,

Cherished and blest.

God knows how deep they lie,

Stored in the breast."

"Heaven and earth shall pass away," said Jesus, "but my words shall not pass away." A good book also possesses the essence of immortality and will survive the decay and ruin of many other things. We are passing through the world but once, and

"For me to have made one soul

The better for my birth,

To have added but one flower

To the garden of earth;

To have sown in the souls of men

One thought that will not die,

To have been a link in the chain of life, Shall be immortality."

The Spirit of the Pioneer.

'I'he pioneers of Pocahontas county were principally tillers of the soil. In every country the life of the pioneer has been a struggle—a battle for life; but here, after a few short years of privation, they were more than conquerors. Here they found the bountiful earth, the teeming mother of riches. This fertile soil, splendid water, and bracing climate; these Iowa prairies-the sod of ages, full of rich, organic matter, the debris of thousands of crops of luxuriant grass—formed the prophecy and also the basis of their subse-quent prosperity. Their history serves to show that it is a good policy to "stick to the farm," and that it is possible to "make the farm pay." The number of those, who have accumulated clever fortunes ranging from ten to thirty or more thousands of dollars on the farms in Pocahontas county, is many times the number of those, who have accumulated similar fortunes by embarking in business in the towns of the county. "They also built churches where today they stand,

For all the people lent a willing hand,

And, when the sabbath bell summoned to prayer, The worldliest put away their week-day care;

And flocked from miles around to hear the word.

And hither came a man with snowy hair; He preached and they believed the holy things they heard.

These were the men-not men but higher powers,-

Whose hardy sinews, stiffening into steel,

Grappling with the wilderness, made it a garden bower,

And laid the sure foundation of the commonweal."

"The old pioneer days," in the language of President Roosevelt at the dedication of the building for the Lousiana Purchase Exposition, May 10,

1903, "are gone with their roughness, their hardships, their incredible toil and their wild, half savage romance. But the need for the pioneer virtues re-mains the same. The peculiar frontier conditions have vanished, but the manliness and stalwart hardihood of the frontiersmen can be given even freer scope under the conditions surrounding the complex industrialism of the present day. The old days were great, because the men who lived in them had mighty qualities; and we must make the new days great by mani-festing the same qualities. We must insist upon courage and resolution, upon hardihood, tenacity and fertility in resource; we must insist upon the strong, virile virtues; and we must insist no less upon the virtues of self-restraint, self-mastery and regard for the rights of others; we must show our abhorrence of cruelty, brutality and corruption in both public and private life." The hardy spirit of the pioneer is manifested in the present time by a readiness to advance along every way, that will secure new conquests for truth and right-eousness, blazing the path and marking the way.

"Oh, blessed is he to whom is given,

The instinct that can tall,

That God is on the field, when He

Is most invisible.

And blessed is he who can tell, Where real right doth lie,

And dares to take the side, that seems Wrong to man's blindfold eye."

The successful men of Pocahontas county are presented to the reader in such a way in this volume, that the story of their struggles and achieve-ments, like a voice from the past, tells how it was done. The veil of mystery has been drawn aside and the reader is told plainly the methods adopted by those, who have achieved the highest degree of success. Here the agriculturist or farmer will learn how the best results have been achieved on Pocahontas county farms. Here the horticulturist, or fruit grower, may learn the conditions of successful fruit culture in this county. Here the one who would embark in raising fine or fat stock, poultry or even "process butter" will find the valuable experience of those who have achieved a high degree of success along these lines. Here the aspiring young teacher will find an illustrious example, and the incentives to a high degree of efficiency in that noble art.

The people of Pocahontas county have indeed caught the spirit of the West; the spirit of efficient purpose and noble achievement; a spirit that faces the facts of life conrageously, hopefully and successfully; a spirit that looks for-ward to the future and is undaunted by present disappointments; a spirit that moves on to educate and elevate; in fine, the spirit of truth, which is mighty to prevail, constitutes the nation's hope and controls the nation's destiny.

Everything has changed but the sky, It is the same that overhung the patient ox or horse team, that drew the canvas-topped schooner across these same prairies half a century ago. The mind reverts to those times and the heart swells with pride and reverence for those hardy pioneers, who, turning their eyes toward the setting sun crossed the great Father of Waters, and braved the dangers and privations of that lonely time, while they laid the foundations of the present progress and prosperity.

The Author's Aim.

The author in the preparation of this volume has kept constantly in view the following objects: To give an accurate narrative of the principal events in the history of this county, that should include all that was valuable to make it a complete record of the past; to avoid all partiality, partisanship and prejudice; to secure a fair representation of every interest and nationality in the county, including the pioneer women and teachers of the public schools, on its one hundred and ten pages of finely engraved portrait work; and in general to make it a volume of real interest and instruction to the young—the boys and girls in the public schools of the county—as well as to those advanced in life; and to the new settler as well as the venerable pioneer, to whose memory it has been specially dedicated.

x PIONEER HISTORY OF POCAHONTAS COUNTY, IOWA:

The opening chapters, including pages 13 to 110, containing a brief synopsis of the Early History of Iowa, are intended to familiarize the reader with the important events in the history, and the public institutions and buildings, of a state, whose history and standing, among the states of the American Union, are worthy of the highest admiration.

The author, conscious that the value of this history would depend largely on the authenticity of its materials and correctness of its statements, has spared no time, labor or expense in his efforts to verify every statement. It contains many lists of proper names that have been obtained from many and very different sources;—the names of county officers from county records, names of homesteaders from the records of the United States land offices, civil and school officers from the records of each town and township, the founders and officers of churches and civic societies from their respective official records. All of these sources of information are supposed to be strictly accurate, and yet in a few instances of early pioneers, now dead or removed from the county, the variations in the spelling of the same name were so numerous, it was difficult to determine their correct form. The utmost vigilance has been constantly exercised and many letters have been written to the postmasters of the county and otners to identify names that were similar, and secure uniformity in the spelling of each A few instances of variation escaped notice. Pages 793 to 808 were unexpectedly printed in the volume, ' without correcting the typographical errors, that had been previously mark-ed, while the author was spending a summer vacation in Puget Sound. These and some other slight variations in names, dates and sections of land, perceived or received too late for correction, have been noted on a separate page at the end of the volume. A review of them will indicate, however, that to the general reader none of them are of any special importance. The printing of this history, as a weekly serial in the columns of the Fonda Times afforded an unusual opportunity for the correction of any matters in regard to which the author was under a misapprehension; and it is believed that the highest degree of accuracy possible in such a work has been attained.

History and Biography.

The study of history is a study of humanity, and that not in ideal conditions but as it exists. "Iruth is stranger than fiction," and history not only furnishes a literature based upon truth, but also some of the most valuable information in the world. History is philosophy teaching by example and warning; it is the unrolled scroll of prophecy. Kossuth termed it, "the revelation of Providence." To forecast the future we must understand the present, and to understand the present we must know the past. Guizot, the great French historian, philosopher and statesman, observed, "Religion opens the future and places us in the presence of eternity; but history brings back the past and adds to our own existence the lives of our fathers." The men who make history do not always have time to write it; yet nothing strengthens a nation so much as familiarity with its history. It makes amends for the brevity of life and is the complement of poetry. We cherish the knowledge of the past that we may enrich the literature of the present, and be inspired to emulate the noble lives of our predecessors.

The study of history, as a means of cultivating the mind and for its immediate practical benefits, ever since the days of Moses, who wrote the pioneer history of Israel, and of Herodotus, the father of profane history, has formed a necessary part of a liberal and thorough education. He, who is able to make the facts and events of history the basis of philosophical reflection and generalization, discovers that there is a living spirit moving through it like the force that links every effect to its cause. God is always the same in dealing with men, and human nature is an invariable factor. One may learn the sure result of certain courses today, by learning what they have been in the past, and he is foolish who does not profit by the recorded successes or mistakes of others.

An easy and excellent grasp on history is obtained by reading the lives of those who make it; and among the most interesting and inspiring books that can be placed in the hands of young people are those that tell the life-story and achievements of the men and women, who have made and left behind them the greatest and best impress upon their church, community or country. The lives of great men are our best instructors, and biography, which is history teaching by example, is one of the most charming and useful studies. A later life may be inspired and strengthened by the principles and achievements of an earlier one. The departed constitute a cloud of witnesses, who, looking upon the living with sympathy, know that human existence is not vanity, but can be made a splendid success.

He who studies the sayings and doings of the pioneers may avoid their mistakes and profit by their successes. The men who succeed are thoughtful, progressive and are never satisfied with ordinary advancement. This volume intended to be an appropriate and an enduring memorial of those who planted the institutions and developed the resources of Pocahontas county during the first fifty years of its history, contains briefly the experience and principles of nearly every one of its leading citizens.

There are indeed many standards of success or greatness; for men's ideas differ greatly as to what constitutes a truly great and successful man. Our Lord Jesus gave utterance to the sentiment, "He that humbleth himself shall be exalted." This is the standard of Heaven, though it is not always recognized on earth. At the head of all biographies stands the Book of Books, "the educator of youth, the guide of manhood and the counselor of age." It is a series of biographies of patriarchs and prophets, princes and heroic leaders, some of whom occupied a very lowly station in common life. This yolume contains the biographical sketches and portraits of many who, from the humblest beginnings, have made the world better by their noble lives and worthy achievements.

> "All who labor wield a mighty power; The glorious privilege to do Is man's most noble dower."

The Portraits and Other Engravings.

The hope is indulged that the numerous portraits and other engravings will prove an interesting and pleasing feature of the volume to every reader. The grouping of nine or more portraits on the same page at a nominal cost of one dollar each, minimized the space and made it possible to secure a portrait of the county officials, both past and present, and one or more repre-sentatives, either of the first or second generation, of most of the pioneer families in each of the towns and townships. The photographs used were obtained either from the persons or their nearest friends, and in a number of instances the one received was the only one in existence. Many of the first settlers in this county never had a photograph taken, and a representative of the family could be secured only through one from the second generation. In order to secure the portraits of some of the first county officials and first settlers in the older townships, it was necessary to use some old and faded photos. It was impossible for the engravers to make as pretty half-tone prints from these as from recent ones. but we did not care to omit them merely for that reason. The portraits have been printed upon fine paper, and the unusually large number of them make this volume a real treasury of human interest whose value, it is believed, will increase with passing years. Sallust says, "I have often heard that Quintus, Publius Scipio and other renowned persons of the Roman commonwealth used to say, that whenever they beheld the images of their ancestors, they felt their minds vehemently excited to virtue." It could not have been the wax nor the marble that possessed this power; but, the recollection of their great actions kindled a generous flame of noble aspiration in their hearts, that could not be quelled until they also had acquired equal fame and glory.

Easy to Find Things.

In order that this volume might be one of easy and ready reference, the title of each chapter has been placed at the too margin of the right hand page; and the townships have been arranged alphabetically, rather than numerically, geographically, or even according to the date of their settlement. The sketches of the pioneers in each township, save a few that were

XH PIONEER HISTORY OF POCAHONTAS COUNTY, IOWA.

received too late, are also arranged in the same order. The index is very coplous, enabling the reader to trace quickly any topic treated in the volume, and the number of the page containing the biographical sketch has been placed tirst after each name. Names not printed under the engravings, on account of a lack of room, may be found in the list of portraits. Family lists, repeated there, show their order according to birth.

The author has endeavored to reach the ideal of a complete, interesting and instructive county history, and if this effort has not been crowned with success, the failure has been in the execution, rather than in the aim and purpose.

He has sang the praise of Iowa, 'The fairest state of all the west; And of Pocahontas county, Where people dwell and prosper well On the prairie or in busy town; Where the sun is bright, and the stars at night Shine like jewels in Nature's crown.

A grateful acknowledgement is made of the valuable assistance rendered by many on whom frequent calls were made to verify doubtful matters, and especially to those, who freely furnished general matter for the narrative portions, in addition to those referred to in the Introductory Note: To the recorders, secretaries and clerks of townships and towns, for official lists of officers; to Mr. James S. Smith for the early history of Plover; to the late Michael Crahan for valuable contributions to the history of Lizard township; to Mr. Fred A. Malcolm for a draught of the Indian battlefield at Pilot Creek; to Messrs. C. A. Grant and C. H. Tollefsrude for photographic views of places of historic interest in the northeast part of the county; to Mr. J. H. Lighter for the free use of the plate for the insertion of his (1903) map of Pocahontas county; to the presidents or superintendents of our state institutions for the numerous and excellent cuts of the Iowa state buildings; to the Interior, Chicago, for the four plates illustrating the Story of Pocahontas; to the Des Moines Daily Capital for the cuts of Governor A. B Cummins and Senator J. P. Dolliver. Also, our indebtedness for the helpful information derived from the Plat Book of Pocahontas County, compiled and published in 1887 by the National Publishing Company. Philadelphia; and the Plat Book published by Mr. J. H Lighter, Rolfe, in 1897. "The printing of the special pages of angraged work was done partly by

The printing of the special pages of engraved work was done partly by the engravers, the Bucher Engraving Company, Columbus, Ohio, and partly by the binders, the Regan Printing House, Chicago.

Mr. George Sanborn.

The Pioneer History of Pocahontas County, as an undertaking or business enterprise, belongs to Mr. George Sanborn, editor and proprietor of the Fonda Times for more than twenty-one years. As it is now issued from the press, in the form of a fine royal octavo volume, it is a fitting memento and culmination of his long period of faithful and acceptable service of the people of this county and vicinity, through the columns of the Times. When he relinquished his interest in the Times to the Fonda Printing and Publishing Company, Jan. 1, 1901, he retained ownership of the Times building and of the Pioneer History, then incomplete. Whilst the author gathered the materials, prepared the copy, read the proofs and arranged the portrait work, including the printing thereof, this was done in response to the request of Mr. Sanborn. To him belongs the credit of projecting the work and of printing it so neatly from new type in the Times office. The people of Pocahontas county are to be congratulated upon the fact, that in outlining the plan and scope of this work, it was not limited to some special recognition of the readers of the Times, but was designed to be an historic tribute to the memory of all the hardy pioneers of the county. The public spirit manifested in launching and completing this work—the most important and valuable coatribution to the literature of Pocahontas county—would seem to merit a high degree of appreciation on the part of those to whose memory it has been unselfishly dedicated.

Indulging the hope, that a considerate judgment will give just recogni-

PREFACE


tion to whatever worth this volume contains, it is now sent forth to accomplish its mission,—to perpetuate the memory of the hardy pioneers of Pocahontas county.


"May the God above Guard the dear friends we love In east or west. Let love more fervent grow, As peaceful ages go, And strength yet stronger grow, Pleesing and blest. Be noble! and the nobleness that lies In other men sleeping, but never dead, Will rise in majesty to meet thine own."

Fonda, July 15, 1904.

٢__

vn." Very truly, R. E. F.





Hon. Albert B. Cummins, Governor of Iowa. Per favor of Des Moines Daily Capitol.

CONTENTS.

1

inter a sure -

Preface	VII
List of Portraits and Other Engravings	XXI
Introductory Note	- 9

FIRST PART.

Early History of Iowa.

CHAPTER I.

LOCATION AND EXTENT. The Mound Builders—Toltecs in Mexico—Incas of Peru CHAPTER II.	15
THE INDIANS OF IOWA. Two Great Nations—The Algonquins—The Sioux—Blackhawk War— Sioux Outlaws—Indian Battles—Western Iowa Treaty CHAPTER III.	21
THE SPIRIT LAKE MASSACRE AND PRELIMINARY EVENTS. Removal of Fort Dodge Military Post—Murder of Sidominadota—The Grindstone War—Other Events—Murder at Lake Okoboji, Spirit Lake and Springfield. CHAPTER, IV.	27
THE RELIEF EXPEDITION TO SPIRIT LAKE. The Facts Learned—Difficulties Encountered—The Return—The Burial Party—The Captives	35
LAST INDIAN TROUBLES IN IOWA. Later Troubles in Minnesota and Northwest—Frontier Soldiers—Sitting Bull—Gen. Custer's Sad Fate CHAPTER VI.	42
SPANISH GRANTS AND IOWA INDIAN TREATIES. The Louisiana Province—Dubuque's Treaty and Grant-Girard Grant-Honori Grant-St. Louis Treaty-Iowa Indian Treaties CHAPTER VII.	48
THE TRANSITIONS FROM DISCOVERY TO STATEHOOD. Fernando De Soto-Marquette and Joliet-La Salle-Louisiana Province Divided-Territory of Missouri-Michigan. Wisconsin, Iowa-Early Settlements-Pioneer Legislature-Territory Named-Territorial Legislation-Territorial Governors-Old Zion Church CHAPTER VIII.	54
STATEHOOD, A HALF CENTURY'S GROWTH. Iowa's Growth-Natural Resources-The Prairies-Rivers and Lakes- Mineral Wealth, Building Rock-Soft Coal, Iron, Zinc, Lead-Sadd. Clay, Gypsum-Chalk-Water-Climate-Agricultural Resources- Commercial Facilities-Railroads CHAPTER IX.	65
THE STATE INSTITUTIONS AND BUILDINGS OF IOWA. Iowa's Capitol—State University—College of Agriculture and Mechanic Arts—Normal School—College for the Blind—Industrial Home for the Blind—School for the Deaf—Institution for Feeble Minded Children—Soldier's Orphan's Home—Soldier's Home—Industrial Schools at Eldora and Mitchellville—Hospitals for the Insane—Peni- tentiaries—Other State Organizations.	83

PIONEER HISTORY OF POCAHONTAS COUNTY, IOWA.

CHAPTER X.

SECOND PART.

History of Pocahontas County.

Pioneer Period, 1855-69.

CHAPTER I.

THE COUNTY ESTABLISHED AND STORY OF POCAHONTAS.

Act of	the	Legislature	-Powha	itan—Poc	ahontas	Weds	John	Rolfe-	
\mathbf{T} he	Desc	endants of	Pocahon	tas-Who	Suggestee	d Poca	hontas	2	113

CHAPTER II.

INDIAN BATTLE AT PILOT CREEK.

The Sioux and the Winnebagoes-The Battle-Indians along the Des	
Moines River-Indian Graves and Relics-Indian Mound-Indians	
Along the Lizard—The Sioux—Indians in Lincoln—Bellville—The	
Pottawattamies 1	25
CHADDED III	

CHAPTER III.

THE SURVEY OF POCAHONTAS COUNTY. The Government Survey of the County-Plan of 137

CHAPTER IV.

TOPOGRAPHY OF THE COUNTY.

CHAPTER V.

FIRST SETTLEMENTS IN THE COUNTY. The Lizard Settlement-Sketches of Pioneers-Embarrassing Events.... 155 CHAPTER VI

FIRST SETTLEMENTS IN THE NORTHEAST PART OF THE COUNTY. The Des Moines Settlement--Sketches of the First Settlers-Lizard and Des Moines Settlers..... 169

CHAPTER VII.

ORGANIZATION OF THE COUNTY.

CHAPTER VIII.

THE COUNTY OFFICERS. County Judges-Board of Supervisors-Auditors-Clerks of the Courts-Treasurers-Recorders-Sheriffs-Superintendents-Surveyors-Coroners-Drainage Commissioners-Attorneys-District Attorneys-District and Circuit Judges-Representatives-State Sepators-Congressmen-General Exhibit of County Officers ,..... 197

CHAPTER IX.

OTHER IMPORTANT EVENTS.

Proceedings of the Board of Supervisors-Newspapers-Honor Roll-First Tax Sale-Highways and Bridges-Wolf Bounty-Unity Pres-byterian Church-Last Buffalo Chase-Last Indian Hunt-Grass and Mosquitoes-Trials and Privations-Pioneer Dwellings-Lost on the Prairie-Postoffices-Trials on the Way-The Prairie Fire-Population -New Settlers 1865-69-Grove Planting-Trapping-Pre-emption

XVI

CONTENTS.

Claims-Homestead--Timber Claim-Source of Supplies-U. S. Land Offices-Railroad Lands-Other Land Grants-District & Circuit Courts-Hait's Sawmill..... 214

Second Period, 1870 to 1882.

CHAPTER X.

PERIOD OF RAILROAD CONSTRUCTION AND TOWNSHIP ORGANIZATION. The First Railroad-Fonda Founded in 1870-Cedar Township's First Settlers-Williams Township, 1863-1870-Townships Organized-Grass-hoppers-Railroad Strikes of 1877-Second Period of Hard Times-Gophers-Blackbirds-Blizzards-Tree Exemptions-Prairie Wolves-Muskrats-Bees and Rabbits-Beavers -Elk-Deer-Wild Ducks, Geese, Cranes and Other Native Birds-Public Improvements-Change of County Seat-Farewell to Old Rolfe-School Lands-Out of Debt in 1876—Delegate to the Centennial—Mail Routes and Post-offices—The Pocahontas Times—Population 1859 to 1895—Census Taken—Churches Established—New Homesteaders—Era of Better Times—1878—Corn.Used for Fuel—Farm Machinery and Mortgages— 1881---First Democratic Convention--New Railroads--Toledo&Northwestern, and Des Moines & Fort Dodge-Des Moines & Northwestern-Boom in Land--Prohibition..... 248

Third Period, 1883 to 1899. CHAPTER X1.

PERIOD OF GROWTH AND DEVELOPMENT. Standard Time Adopted—Drainage of the County--Democratic Party Organized—Peoples' Party-Corn Record--Nursery of D. C. Williams -Farmers' Alliance-Crops of 1890-County Farm--Free Mail Delivery-Good Roads-Populist Party Organized-1893, Cyclone Year-Mulct Law-Drought-Nebraska Relief-Saloon Issue-Hog Cholera

CHAPFER XII.

BELLVILLE TOWNSHIP.

First Settlers-Public Schools-Teachers and Officers-Civil Officers-Emmanuel German Church-First Birth and Death-Bellville Creamery—Other Early Settlers—Biographical Sketches—County Officers— Palmer—Blanden Stock Farm—Signs of Progress—Tornado of 1878... 335 CHAPTER XIII.

CEDAR TOWNSHIP.

Civil Officers-School Officers and Teachers-Marvin-Fonda-Town Offi-Ceres-Cemetery-High School-Teachers and Graduates-Railway Agents-Postmasters-Churches-G. A. R. Post-Fraternal Organi-zations-Big Four District Fair-Fonda Creamery-Northern Tele-phone Co-Tornado of 1882-Fonda in 1900-Personal Sketches-

CHAPTER XIV.

CENTER TOWNSHIP.

ly Settlement—Officers—School Officers—Pocahontas in 1900— Churches—Wooing a Railroad—Newspapers—Shannon and Charlton Early Ranches-Creamery-Pocahontas Point-First Sunday School-Public Officers-Leading Citizens-Case Sisters' Section 452

CHAPTER XV.

CLINTON TOWNSHIP.

General Features-Officers-Rolfe in 1900-Town Officers-No Saloons -Cemetery-Historic Incidents-Agents and Postmasters-Schools Teachers and Graduates-Public Spirit-Park-Good Roads-Banks-Churches-County Mutual Insurance Association-County Bible Society-Egg Packing House-Telephone Company-Mill-News-papers-Cuban Soldiers-Sketches of Pioneers-Assessment in 1870. 481 CHAPTER XVI.

COLFAX TOWNSHIP.

First Settlers-Organization and Officers-Schools, Officers and Teachers

XVIII PIONEER 1	HISTORY O	F POCAHONTAS	COUNTY	, IOWA.
-----------------	-----------	--------------	--------	---------

-Creamery-Swede Churches-Sketches of Pioneers-Sod Shanties- Purgatory Slough-County Officers	534
· CHAPTER XVII.	004
DES MOINES TOWNSHIP. Surface Features—Pre emptors and Homesteaders—Officers—Civil War Volunteers—Old Rolfe—County Officers—Families in 1880—Cooper- town—Leading Citizens CHAPTER XVIII.	559
DOVER TOWNSHIP	
DOVER TOWNSHIP. First Settlers—Officers—Cemeteries—Varina in 1901—Churches—Leading Citizens—First Death	571
CHAPTER XIX.	
GRANT TOWNSHIP. Early History—Summary of Progress—Recent Growth—Rusk—Creamery Officers—Schools—Church—Uniformly Republican—County Officers —County Farm—Wellington Farm—Elk and Deer—Pioneer Women —Leading Citizens—Rake's Salve CHAPTER XX.	595
LAKE TOWNSHIP.	
General Features—Settlement—Organization and Officers—Schools—Gil- more City—Newspapers, Banks and Churches—Rural Free Delivery— Leading Citizens—Captain Beers' Wheelboat and Early Exploits on the Des Moines River. CHAPTER XXI.	619
LINCOLN TOWNSHIP.	
Henry C. Carter—First Settlers—Officers—Schools—Church—County Officers—Leading Citizens	638
LIZARD TOWNSHIP. General Features—Pioneer Settlers—Severities and Hardships—Fear of Indians—Settlers After the Civil War—Officers—County Officers— Schools—Young People—Postoffice—Cemetery—Churches—Oxen and Horses—Leading Citizens—The Irish in Lizard Township CHAPTER XXIII.	
MARSHALL TOWNSHIP. General Features—Thornton, Greene & Co. Farm—Early Settlement— Officers—Schools and Teachers –Groves—Incidents—County Officers —Leading Citizens CHAPTER XXIV.	679
POWHATAN TOWNSHIP.	
Powhatan-Early Settlement-Interesting Events-Historic Addresses -Difficulties and Trials-Officers-Schools-Plover in 1902-Churches -Poultry Yard-County Officers-Leading Citizens-Brodsky's Fine Stock Sales-Old Abe, the War Eagle-Gandertown-Powhatan- Postin Day Contest-Other Election Contests CHAPTER XXV.	
SHERMAN TOWNSHIP. General FeaturesEarly SettlementOfficers-SchoolsInteresting EventsWare in 1902-Bank-Creamery-Public OfficersLeading Citizens	732
SWAN LAKE TOWNSHIP.	
General Features—Early Settlement—Stock Farms—Postoffices—Officers —Schools—Public Officers—Incidents—Laurens—Great Fire of 1898— Officers—Churches—High School—Noble Opera House—G. A. R. Post —Banks—Elevator Companies—Poultry Dealers—Mill—Process But- ter—Rural Telephones—Newspapers—Laurens in 1902—Leading Citi- zens.	747

CONTENTS.

CHAPTER XXVII.

General FeaturesEarly SettlementOfficersCounty OfficersSchools HavelockGreat LongevityIn 1882OfficersSchool and Churches In 1902BanksThe ItemCreameryRural Free Delivery Routes and CarriersRural TelephoneWilliams' NurseryOld Soldiers' and Settlers' ReunionsLeading CitizensClinton Farm	187
CHAPTER XXVIII.	
BIOGRAPHICAL SKETCHES.	315
CHAPTER XXIX. GARFIELD TOWNSHIP.	
Organization and Officers	344
CHAPTER XXX.	
THE PUBLIC SCHOOLS. Their Development—Report for 1903—Consolidation—Teachers'Institutes and Normal Training Schools—Teachers' Library	346
COUNTY ORGANIZATIONS. Physicians—Attorneys—Druggists—Editors—Sunday Schools—Temper- ance Alliance	351
APPENDIX.	
Public Officers from 1900 to 1904—Spanish War Volunteers—Church Growth—Material Growth. Second S	367
ADDENDA.	
Pocahontas County Farmers' Institute	901 902 903

XIX

LIST OF PORTRAITS

And Other Engravings, Alphabetically Arranged.

Adams, Minnie, Haffele	376
Agricultural College, Main Build-	
ing	64
Agricultural College, Morrill Hail	68
" " Farm Barns	72
Ainslie, George H. Rev	415
Allen, Charles S.	761
" Charles S., Residence	741
" Daniel J	760
" Joseph H	456
" Joseph H. Residence	457
Anderson, Robert	697
Apples, Patten's Greening	900
Atkinson, William F. & Mrs	681
Avery, Oscar F. Mrs	168
Barron, Port C. & Mrs. Mary E	465
Barthel, O. H. Dr	452
Beam, W. W. Dr	303
Beard, Edward L	408
Beers, Percy M	624
Beneke, Diederic & Family:	
Henry, John, Diederic, Mrs.	
Beneke, William and Mary	640
Beneke, Rudolph, Residence &	
Family: Anton, August, Ru-	

dolph, Henry, Mrs. & Annie,	
Mr. & Mary, Barbary	345
Beswick, Robert F	428
" Robert F., Residence	581
Bissell, Hiram W	196
Blake, D. O	456
Blomberg, Andrew G. & Family	617
Bollard, Joseph B	441
" May Ella	196
" Richard D	196
Bott, William	428
Boyd, Simon P	536
Bradshaw, Zenas C. Rev	329
Brennan, J. F. Rev	372
Brick School House, Old Rolfe	216
Bridges, William F., Mrs., William	
C. & John	404
Bruce, James J	488
" James J., Mrs	489
" Marion	302
Bruce & McEwen's Store	216
Brower, George L. & Mrs	249
Brown, Orlando & Roana	405
" R. P	
Budolfson, B. C.	453
•	

 $(\mathbf{X}\mathbf{X})$

LIST OF PORTRAITS.

Burnip, Robert, Rev 440	Curkeet, William J. & Mrs 580
Busby, Jean, Mrs 249	Dart, Amos 409
Butler. Stephen, Rev 625	Davis, Arthur W 328
Byrne, Matthew	Deaf, State Industrial School, 92,
	00 169
Calligan, Maggie	99
" Thomas J 453	Des Montes Diver Valley 217
Campbell, William E. & Mrs 489	Detwiller. John 408
Carroll, James A 408	DeWolf, Merton E 761
" Joseph, M. D., Mrs, Alma	Donahoe, Rose Ann 665
& Flora 752	Dorton, George M
Carroll, P. J., Rev 329	Dower, T. J. Dr
Capitol, Iowa State 14	Doyle, Terrence 197
" Old One, Iowa City60, 112	Dunn, Alexander
Carpenter, John D 388	Duty, George H., Rev 415
Carstens, Jacob	
" Jacob & Residence 664	Eaton, Adelia 376
Catholic Cemetery, Lizard 1	" Harvey 409
" Church, Gilmore City 625	" Jennie 376
	Edgar, David W., Dr 303
10116	Ellis, Edward, Mrs. & Maud (Dah-
Sacred ficard,	lin) 404
Pocahontas, Dedicated	Elsen, Charles 197
Nov. 6, 1962 459	" " Residence 648
Chapman, Harriet Clemens 441	Elsen, Charles B 664
" Joseph 866	England, Llewellyn E 481
Charlton, Charles A 196	" L. E., Mrs 489
Children's Chorus,* Presbyterian	Desight Homes E & Mrs 665
Church, Fonda 377	Enright, Thomas F. & Mrs 665
Christeson, Ole E 453	Fairburn, George
Clark, W. S	George, Mrs
Clifton, Charles W., Rev. 855	" George, Residence 233
Coal Region Mississippi Vailey 150	perguson, Duncan
Colfax Township. S. P. Boyd 536	" Duncan, Residence 558
Collins, William J 665	••••••••••••••••••••••••••••••••••••••
Condon, Ellen	\mathbf{F} ISH, RUMEYH D
Conroy, Frank M 360	Fitzgerald, Wilham 37:
Cooper, Beriab 480	
Core, George W 513	
County Asylum & House 200	
"Seat, Old Rolfe 201	
" " Pocahontas	
I UCautonitas	
Officers, it. D. Bonard 100	Tready berrait manoe 201
	L COLLE DOLLOUT DULIGHIG 00.
Court House, Old Rolfe 279	
" " †Pocahontas & County	Fonda & Vicinity, A. B. Wood 249
Officials in 1896 200	" " Dollie Wykoff 376 " Geo B Saphorn 440
Craft, George G 441	Geo. D. Danoom. H
Crahan, Michael & Family 512	Harvey Labou 403
Crahan, Michael, Residence 513	J. D. Machey 400
" Store Block 512	" Maud Jordan 44
Crilly, Rose Ann 665	Ford, Walter 664
Crummer, John A. & Mrs 594	Fraser, Charles E. & Mrs 52a
Cummins, Albert B XIV	

*Third Row: Rev. R. E. Flickinger, leader; Minnie Haffele, organist; Rosa Selzer, Flor-ence Ellis, Carrie Busby, Mary Cartlidge, Florence Farley, Edna Dunn, Sarah Weaver, Bes-ste Karr, Jessie McDerunott, Rena Busby, Edith Haffele, Mrs. Flickinger. Second Row: Bert Forbes, Robert Beswick, Alma McMichael, Madge Hughes, Hazel Wilde, Mata Bargren, Minnie Swenson, Ethel Dunn, Velma Brown, Theo Stevens, Pearl Eaton, Valley Heflin, Roy Longnecker. First Row: Arthur Messenger, Harrison Busby, Gracie Elizzard, Erma Rule, Charlotte Busby, Mazie Ellis, Laura Sargent, Ruth Sargent, Gertrude S. Eaton, Lolo Nichols, Lilly Selzer, Bessie Beswick, Linn Forbes, Newell Forbes, June Bollard-42.

†County Officials: F. G. Thornton. auditor; Michael Bartosh, citizeu; F. L. Dinsmore, county attorney; Michael A. Hogau, supervisor; O. P. Malcolm, deputy treasurer; J. J. Bruce, chairman, supervisors; F. H. Plumb, clerk; R. D. Bollard, recorder; May Ella Bollard, deputy recorder; Terrence Doyle, supervisor; C. A. Oharlton, treasurer; J. A. Crummer, sheriff; J. W. Wallace, deputy sheriff; H. W. Bissell, surveyor; C. M, Hunt, deputy auditor.

XXII PIONEER HISTORY OF POCAHONTAS COUNTY, IOWA.

" John, Mrs	697
" John, Mrs John, Log House	1
Theoba Locoph & Mag	372
Fucus, Joseph & Mis	014
Fuchs, Joseph & Mrs Garlock, Abram O "Abram O., Mrs Garrison, Brick Block	414
" Abram O., Mrs	415
Garrison, Brick Block	180
	505
Coological Formations	146
Geological Formations Gilchrist, Fred C James C., Prof Gill, Samuel H Gilmore City, Catholic Church Gattfried Dulle A	
Glichrist, Fred U	761
" James C., Prof	740
Gill, Samuel H	786
" Samuel H Residence	78
Gilmone Otty Outholie Oburch	628
Gilmore City, Catholic Church	
Gottfried, Della A Grant, Uyprian A. & Mis (Vyprian A., Residence	37(
Grant, Uyprian A. & Mis	516
" Cyprian A., Besidence	51
Nonton	010
	616
Grapes, Fluke's Seeding	904
Grasses Native, Frontispiece, (1)	
Prairie or Panic 3 ¹ feet: (2)	
Fine Slough or Fresh Water	
Dand El facts (2) Wild Das	-
Cora, 1_2 reed; (3) with Rye]
 Twp. Group, Mrs. H. L. Norton. Grapes, Fluke's Seedling. Grasses Native, Frontispiece, (1) Prairie or Panic 3½ feet; (2) Fine Slough, or Fresh Water Cord, 7½ feet; (3) Wild Rye Greene, Rufus & Mrs. Gunderson, Charles L. & Family. Hakes, Montague. 	68(
Gunderson, Charles L. & Family.	598
Hakes Montague	761
Wait William H & Mrs	168
Hall, William Desideres	
william, Residence	389
Hamble, Philip & Mrs	712
Hamerson, John, Rev	44(
Hancher Barney Mrs	69'
Hanson Loonard D	19
nauson, Leonard B	
Gunderson, Obarles L. & Family. Hakes, Montague	536
Harvey, Ora & Mrs	21
Havelock, Public School Building	78'
Hawkins R K	36(
Hawking, D, H.	
	408
Hawley, Charles A. & Mrs	68
Hazlett, William	46
Heald, George A	45
Healy William H	329
Hondorson George	69
Henderson, George	50
George w	50.71
James & Mrs	11
Hersom, Samuel T. & Mrs	420
Higgins, J. W., Dr.	753 19
Hogan Michael A	19
Holmon John A & Mrg	544
HUIMES, JUIN A. & MIS	170
Hersom, Samuel T. & Mrs Higgins, J. W., Dr Hogan, Michael A Holmes, John A. & Mrs Hronek, Frank E "Frank & Mrs Hubbell, Alexander F. & Mrs "Frances M., Mrs Hubel, William A. & Mrs Hudek, Joseph	47) 47)
" Frank & Mrs	47
Hubbell, Alexander F. & Mrs	58
" Frances M., Mrs.	58
Flubal William A & Mrs	
Hudel Logenh	71.
HUREK, JOSEDH	71
TT I G T T T T	45
Hughes, George & Mrs	45
Hudek, Joseph Hughes, George & Mrs George, Residence	45) 36) 42
Hughes, George & Mrs George, Residence Hunt, C. M.	45
Hughes, George & Mrs George, Residence Hunt, C. M	45 36 42 19
Hunt, C. M	45 36 42 19 45
Hunt, C. M	45 36 42 19 45 40
Hunt, C. M Hunter, Robert Ibaon, Peter G Indian Battle Field, Pilot Creek.	45) 36) 42 19) 45) 40) 12)
Hunt, C. M Hunter, Robert Ibaon, Peter G Indian Battle Field, Pilot Creek.	$\begin{array}{c} 450 \\ 360 \\ 42 \\ 190 \\ 450 \\ 400 \\ 120 \\ 3 \end{array}$
Hunt, C. M. Hunter, Robert. Ibson, Peter G. Indian Battle Field, Pilot Creek. "Massacre, Gardner Home"	$\begin{array}{c} 450 \\ 360 \\ 42 \\ 190 \\ 450 \\ 400 \\ 120 \\ 3 \end{array}$
Hunt, C. M. Hunter, Robert. Ibson, Peter G. Indian Battle Field, Pilot Creek. "Massacre, Gardner Home"	45) 36) 42 19) 45) 40) 12)
Hunt, C. M Hunter, Robert Ibaon, Peter G Indian Battle Field, Pilot Creek.	$\begin{array}{c} 450 \\ 360 \\ 42 \\ 190 \\ 450 \\ 400 \\ 120 \\ 3 \end{array}$

Iowa State Capitol, Des Moines '' State Capitol, Iowa City '' State Hospital for Insane '' State Institution for Feeble	14
State Capitol, Iowa City	112
State Hospital for Insane	106
Minded	0.4
Minded Iowa State Normal School "State School for Deaf, 92, 99, Iowa State University Ruidiage	94 90
" State School for Doof 09 00	168
Iowa State University Buildings:	100
Medical Old Capitol Lib-	
rary Science Hall 60: (bem-	
ical Laboratory, 100: Close	
Medical, Old Capitol, Lib- rary, Science Hall, 60; Chem- ical Laboratory, 100; Close Hall, 78; Medical Hospital,	
162; Natural Science Hall	84
	489
Jarvis, Henry & Mrs. Johnson, Claus '' George F. & Mrs '' J. R Jolliffe, John B. Jordan, Maud Marshall Keenan, M. J. Kelleher, James J. Kelleher, James J. Keeley, Maud Sargent Kelly, Charles J., Dr. Keinedy, John	197
". George F. & Mrs	752
" J. R	409
" M. Sophia, Dr	440
Jolliffe, John B	697
Jordan, Maud Marshall	441
Keenan, M. J	196
Kelleher, James J	453
Kees, John A., Rev	460
Kelley, Maud Sargent	441
Kelly, Charles J., Dr	665
Kennedy, John "William C	440
" William C	481
William C., Mrs	489
Kent, John B., Col. & Mrs	484
Kerr, Samuel H. & Mrs	525
"William C., Mrs Kent, John B., Col. & Mrs Kerr, Samuel H. & Mrs "Samuel H. Residence Kezer, Charles & Mrs Kezer, Charles & Mrs	558
Kezer, Charles of mis	344
Lange, Louie E.	$\frac{344}{302}$
Large, Louie E. Larson, Torkel, Helen Mrs., Hor-	344 302
Large, Louie E. Larson, Torkel, Helen Mrs., Hor- ace, Ira, Iva, Cora & Ella	344 302 617 752
Large, Louie E. Larson, Torkel, Helen Mrs., Hor- ace, Ira, Iva, Cora & Ella Lattroad, Caluip P.	344 302 617 753 505
Lauge, Louie E. Larson, Torkel, Helen Mrs., Hor- ace, Ira, Iva, Cora & Ella Laurens, M. E. Church Leithead, Calvin P.	344 302 617 753 505 429
Lauge, Louie E Larson, Torkel, Helen Mrs., Hor- ace, Ira, Iva, Cora & Ella Laurens, M. E. Church Leithead, Calvin P. Lemp, John	344 302 617 753 505 428 372
Lauge, Louie E. Larson, Torkel, Helen Mrs., Hor- ace, Ira, Iva, Cora & Ella Laurens, M. E. Church Leithead, Calvin P. Lemp, John. Lenjhan, Thomas M., Rev	344 302 617 753 505 428 372 610
Lauge, Louie E. Larson, Torkel, Helen Mrs., Hor- ace, Ira, Iva, Cora & Ella Laurens, M. E. Church Leithead, Calvin P. Lemp, John Lenihan, Thomas M., Rev Lieb, Louisa, Mrs	344 302 617 753 505 428 372 610 616
Large, Louie E. Larson, Torkel, Helen Mrs., Hor- ace, Ira, Iva, Cora & Ella. Laurens, M. E. Church. Leithead, Calvin P. Lemp, John. Lenjhan, Thomas M., Rev. Lieb, Louisa, Mrs. "Louie J. & William C	344 302 617 753 505 428 372 610 616 524
Large, Louie E. Larson, Torkel, Helen Mrs., Hor- ace, Ira, Iva, Cora & Ella. Laurens, M. E. Church. Leithead, Calvin P. Lemp, John. Lenihan, Thomas M., Rev. Lieb, Louisa, Mrs. '' Louie J. & William C. Lighter, Joseph H. Lind, Niels A., Shorthorns.	$\begin{array}{c} 344\\ 302\\ 617\\ 753\\ 505\\ 428\\ 372\\ 610\\ 616\\ 524\\ 559\end{array}$
Lauge, Louie E. Larson, Torkel, Helen Mrs., Hor- ace, Ira, Iva, Cora & Ella. Laurens, M. E. Church. Leithead, Calvin P. Lemhan, Thomas M., Rev. Lieb, Louisa, Mrs. '' Louie J. & William C. Lighter, Joseph H. Lind, Niels A., Shorthorns. Linde, John P. Rev.	$\begin{array}{c} 344\\ 302\\ 617\\ 753\\ 505\\ 428\\ 372\\ 610\\ 616\\ 524\\ 559\\ 545\\ \end{array}$
Lauge, Louie E. Larson, Torkel, Helen Mrs., Hor- ace, Ira, Iva, Cora & Ella Laurens, M. E. Church. Leithead, Calvin P. Lemp, John. Lenihan, Thomas M., Rev. Lieb, Louisa, Mrs. '' Louie J. & William C. Lighter, Joseph H. Lind, Niels A., Shorthorns. Lindell, John P., Rev. Linnan, Michael W.	$\begin{array}{c} 344\\ 302\\ 617\\ 753\\ 505\\ 428\\ 372\\ 610\\ 616\\ 524\\ 559\\ 545\\ 373\\ \end{array}$
Lauge, Louie E	$\begin{array}{c} 344\\ 302\\ 617\\ 753\\ 505\\ 428\\ 372\\ 610\\ 616\\ 524\\ 559\\ 545\\ 373\\ 1\end{array}$
Large, Louie L. Larson, Torkel, Helen Mrs., Hor- ace, Ira, Iva, Cora & Ella Laurens, M. E. Church Leithead, Calvin P. Lemp, John Lenjhan, Thomas M., Rev. Lieb, Louisa, Mrs. Lib, Louis J. & William C Lighter, Joseph H. Lind, Niels A., Shorthorns Lindell, John P., Rev. Lindell, John P., Rev. Linan, Michael W. Lizard, Catholic Cometery,	344 302 617 753 505 428 372 610 616 524 559 545 373 1
Large, Louie L. Larson, Torkel, Helen Mrs., Hor- ace, Ira, Iva, Cora & Ella Laurens, M. E. Church Leithead, Calvin P. Lemp, John Lenjhan, Thomas M., Rev. Lieb, Louisa, Mrs. Lib, Louis J. & William C Lighter, Joseph H. Lind, Niels A., Shorthorns Lindell, John P., Rev. Lindell, John P., Rev. Linan, Michael W. Lizard, Catholic Cometery,	$\begin{array}{c} 344\\ 302\\ 617\\ 753\\ 505\\ 428\\ 372\\ 610\\ 616\\ 524\\ 559\\ 545\\ 373\\ 1\\ 665\\ \end{array}$
Large, Louie L. Larson, Torkel, Helen Mrs., Hor- ace, Ira, Iva, Cora & Ella Laurens, M. E. Church Leithead, Calvin P. Lemp, John Lenjhan, Thomas M., Rev. Lieb, Louisa, Mrs. Lib, Louis J. & William C Lighter, Joseph H. Lind, Niels A., Shorthorns Lindell, John P., Rev. Lindell, John P., Rev. Linan, Michael W. Lizard, Catholic Cometery,	524
Large, Louie L. Larson, Torkel, Helen Mrs., Hor- ace, Ira, Iva, Cora & Ella Laurens, M. E. Church Leithead, Calvin P. Lemp, John Lenjhan, Thomas M., Rev. Lieb, Louisa, Mrs. Lib, Louis J. & William C Lighter, Joseph H. Lind, Niels A., Shorthorns Lindell, John P., Rev. Lindell, John P., Rev. Linan, Michael W. Lizard, Catholic Cometery,	$524 \\ 697$
Large, Louie L. Larson, Torkel, Helen Mrs., Hor- ace, Ira, Iva, Cora & Ella Laurens, M. E. Church Leithead, Calvin P. Lemp, John Lenjhan, Thomas M., Rev. Lieb, Louisa, Mrs. Lib, Louis J. & William C Lighter, Joseph H. Lind, Niels A., Shorthorns Lindell, John P., Rev. Lindell, John P., Rev. Linan, Michael W. Lizard, Catholic Cometery,	$524 \\ 697 \\ 536$
Large, Louie L. Larson, Torkel, Helen Mrs., Hor- ace, Ira, Iva, Cora & Ella Laurens, M. E. Church Leithead, Calvin P. Lemp, John Lenjhan, Thomas M., Rev. Lieb, Louisa, Mrs. Lib, Louis J. & William C Lighter, Joseph H. Lind, Niels A., Shorthorns Lindell, John P., Rev. Lindell, John P., Rev. Linan, Michael W. Lizard, Catholic Cometery,	$524 \\ 697$
Large, Louie L. Larson, Torkel, Helen Mrs., Hor- ace, Ira, Iva, Cora & Ella Laurens, M. E. Church Leithead, Calvin P. Lemp, John Lenjhan, Thomas M., Rev. Lieb, Louisa, Mrs. Lib, Louis J. & William C Lighter, Joseph H. Lind, Niels A., Shorthorns Lindell, John P., Rev. Lindell, John P., Rev. Linan, Michael W. Lizard, Catholic Cometery,	$524 \\ 697 \\ 536 \\ 536 \\ 536$
Large, Louie L. Larson, Torkel, Helen Mrs., Hor- ace, Ira, Iva, Cora & Ella Laurens, M. E. Church Leithead, Calvin P. Lemp, John Lenjhan, Thomas M., Rev. Lieb, Louisa, Mrs. Lib, Louis J. & William C Lighter, Joseph H. Lind, Niels A., Shorthorns Lindell, John P., Rev. Lindell, John P., Rev. Linan, Michael W. Lizard, Catholic Cometery,	524 697 536 536 388
Large, Louie L. Larson, Torkel, Helen Mrs., Hor- ace, Ira, Iva, Cora & Ella Laurens, M. E. Church Leithead, Calvin P. Lemp, John Lenjhan, Thomas M., Rev. Lieb, Louisa, Mrs. Lib, Louis J. & William C Lighter, Joseph H. Lind, Niels A., Shorthorns Lindell, John P., Rev. Lindell, John P., Rev. Linan, Michael W. Lizard, Catholic Cometery,	524 697 536 536 388 409
Large, Louie L. Larson, Torkel, Helen Mrs., Hor- ace, Ira, Iva, Cora & Ella Laurens, M. E. Church Leithead, Calvin P. Lemp, John Lenjhan, Thomas M., Rev. Lieb, Louisa, Mrs. Lib, Louis J. & William C Lighter, Joseph H. Lind, Niels A., Shorthorns Lindell, John P., Rev. Lindell, John P., Rev. Linan, Michael W. Lizard, Catholic Cometery,	524 697 536 536 388 409 408
Large, Louie L. Larson, Torkel, Helen Mrs., Hor- ace, Ira, Iva, Cora & Ella Laurens, M. E. Church Leithead, Calvin P. Lemp, John Lenjhan, Thomas M., Rev. Lieb, Louisa, Mrs. Lib, Louis J. & William C Lighter, Joseph H. Lind, Niels A., Shorthorns Lindell, John P., Rev. Lindell, John P., Rev. Linan, Michael W. Lizard, Catholic Cometery,	524 697 536 536 388 409 408 696
Larger, Lottle L. Larson, Torkel, Helen Mrs., Hor- ace, Ira, Iva, Cora & Ella Laurens, M. E. Church. Leithead, Calvin P. Lemp, John. Lenihan, Thomas M., Rev. Lieb, Louisa, Mrs. '' Louie J. & William C. Lighter, Joseph H. Lind, Niels A., Shorthorns. Lindell, John P, Rev. Lindell, John P, Rev. Linnan, Michael W. Lizard, Catholic Cemetery. '' Twp. & Vicinity, Rose Ann Donahoe. Lothian, John W., Rev. Loughead George N. Lowrey, Gad C. & Mrs. '' Jason H. Lucas, David C., Mrs., Jennie, Mabel, Eben, Howard. Lynch, William & Mrs. MacKey, John B, & Mrs. MacVey, Frank L. & William Lee '' Thomas L. & Mrs.	524 697 536 536 536 388 409 408 696 480
Larger, Lottle L. Larson, Torkel, Helen Mrs., Hor- ace, Ira, Iva, Cora & Ella Laurens, M. E. Church. Leithead, Calvin P. Lemp, John. Lenihan, Thomas M., Rev. Lieb, Louisa, Mrs. '' Louie J. & William C. Lighter, Joseph H. Lind, Niels A., Shorthorns. Lindell, John P, Rev. Lindell, John P, Rev. Linnan, Michael W. Lizard, Catholic Cemetery. '' Twp. & Vicinity, Rose Ann Donahoe. Lothian, John W., Rev. Loughead George N. Lowrey, Gad C. & Mrs. '' Jason H. Lucas, David C., Mrs., Jennie, Mabel, Eben, Howard. Lynch, William & Mrs. MacKey, John B, & Mrs. MacVey, Frank L. & William Lee '' Thomas L. & Mrs.	524 697 536 536 536 388 409 408 696 480 712
Larger, Lottle L. Larson, Torkel, Helen Mrs., Hor- ace, Ira, Iva, Cora & Ella Laurens, M. E. Church. Leithead, Calvin P. Lemp, John. Lenihan, Thomas M., Rev. Lieb, Louisa, Mrs. '' Louie J. & William C. Lighter, Joseph H. Lind, Niels A., Shorthorns. Lindell, John P, Rev. Lindell, John P, Rev. Linnan, Michael W. Lizard, Catholic Cemetery. '' Twp. & Vicinity, Rose Ann Donahoe. Lothian, John W., Rev. Loughead George N. Lowrey, Gad C. & Mrs. '' Jason H. Lucas, David C., Mrs., Jennie, Mabel, Eben, Howard. Lynch, William & Mrs. MacKey, John B, & Mrs. MacVey, Frank L. & William Lee '' Thomas L. & Mrs.	524 697 536 536 536 388 409 408 696 480 712 481 196
Larger, Lottle L. Larson, Torkel, Helen Mrs., Hor- ace, Ira, Iva, Cora & Ella Laurens, M. E. Church. Leithead, Calvin P. Lemp, John. Lenihan, Thomas M., Rev. Lieb, Louisa, Mrs. '' Louie J. & William C. Lighter, Joseph H. Lind, Niels A., Shorthorns. Lindell, John P, Rev. Lindell, John P, Rev. Linnan, Michael W. Lizard, Catholic Cemetery. '' Twp. & Vicinity, Rose Ann Donahoe. Lothian, John W., Rev. Loughead George N. Lowrey, Gad C. & Mrs. '' Jason H. Lucas, David C., Mrs., Jennie, Mabel, Eben, Howard. Lynch, William & Mrs. MacKey, John B, & Mrs. MacVey, Frank L. & William Lee '' Thomas L. & Mrs.	524 697 536 536 536 388 409 408 696 480 712 481 196
Larger, Louie L. Larson, Torkel, Helen Mrs., Hor- ace, Ira, Iva, Cora & Ella Laurens, M. E. Church Leithead, Calvin P. Lemp, John Lenihan, Thomas M., Rev. Lieb, Louisa, Mrs '' Louie J. & William C. Lighter, Joseph H. Lind, Niels A., Shorthorns Lindell, John P, Rev. Lindan, Micbael W. Lizard, Catholic C+metery '' Twp. & Vicinity, Rose Ann Donahoe Lothian, John W., Rev. Loughead George N. Lowrey, Gad C. & Mrs. '' Jason H. Lucas. David C., Mrs. Jennie, Mabel, Eben, Howard Lynch, William & Mrs. MacVey, Frank L. & William Lee '' Thomas L. & Mrs.	524 697 536 536 536 388 409 408 696 480 712 481

LIST OF PORTRAITS.

Map, Coal Region, Mississippi Valley Map, Pocahontas County 1861 "Pocahontas County 1903 Supervisors' Districts "Townships & Sections	
Valley	. 150]
Map, Pocabontas County 1861	. 194
Pocahontas County 1903	. 905
" Supervisors' Districts	. 204]
" Townships & Sections	. 140
Martin, Samuel S Mathers, Ellen W. Struthers	. 408 .
Mathers, Ellen W. Struthers	. 489 -
Mathers, Ellen W. Struthers Maxwell, Alexander & Mrs McCaffrey, D. F., Rev McCartan, Thomas F McCaslin, R. R McComb, David S., Rev McComb, David S., Rev	. 536 . 373 (
McCaffrey, D. F., Key	· 343 · 453
McCartan, Thomas F	. 453
McCashin, R. D	. 219
McConlo, David S., Id Mrs McEwen, Alexander & Mrs William D., Esq169	. 697
William D., Esq169	, 504
" William D., Mis	. 415
William D., Residence	. 181
Will D Will D., Residence	. 456
" Will D., Residence	. 457
McKinney, Samuel W	. 536
McManus, F. W., Dr	. 624
Medical Hospital, State	. 162
McKinbey, Samuel W McKanus, F. W., Dr Medical Hospital, State Mercer, Effie, Nellie, Celina, Ma	y
Mercer, James & Mrs.	. 377
Mercer, James & Mrs	. 429
Metcalf, Fred A., Rev	. 696
Methodist Church, Laurens "Church, Pocahontas"	753
Church, Pocadontas.	461 497
" Church, Kone	· · 生? /
Miller, Maud Fuller	453
Mitchell, William L Monument, Iowa Soldiers' "Spirit Lake	109
Monument, Iowa Soluters	41
Mulholland David	624
Mullon John P & Mrs	420
Nelson Swan & Mrs	344
Nichols, John C. & Mrs	. 361
Mulholland, David Mullen, John P. & Mrs Nelson, Swan & Mrs Nichols, John C. & Mrs Norton, Herkimer L., Mrs Nowlan David, Dr.	616
Nowlan, David, Dr	787
Olsson, Carl E., Rev	545
Onken, William & Family	649
Osburn, Benjamin F., Mrs	440
Pape, W. A., Rev	458
Parrish, Charles E.	616
Norton, Herkimer L., Mrs Nowlan, David, Dr Olsson, Carl E., Rev Onken, William & Family Osburn, Benjamin F., Mrs Pape, W. A., Rev Parrish, Charles E Felix W. & Mrs Patterson Michael F., Dr	303
Patterson, Michael F., Dr.	11 300 ht.
of Mangal	232
Derlying Charles Rev & Mrs.	545
Perkins, Charles, Lot of Mrs.	544
" Alexander, Barn	648
Patterson, Michael F., Dr "Clarence M. (at rig of Manse) Perkins, Charles, Rev & Mrs Peterson, Alexander & Mrs "Alexander, Barn Pfeiffer, Godfrey & Mrs Didet Grack Rettle Field	408
Pilot Creek Battle Field	126
" " & Des Moines Riv	ver
Valleys	201
Plumb, Frank H	196
Pocahontas, Buelah Avenue,*18	896 473
Pliot Creek Battle Flat " & Des Moines Riv Valleys Plumb, Frank H Pocahontas, Buelah Avenue,* 18 " Indian Princess	117

" M. E. Church 461	
Pocahontas Public School Building 473	
" Sacred Heart Catholic	
Church	
Pocahontas & Vicinity, Joseph	
Hndek	
Pest, Nathan 376	
Powhatan & Vicinity, Robert	
Pest, Nathan	
Downhafan's Gryve	
Presbyterian Church, Fonda 375	
Manse, Fonda 232	
" Church, Rolfe 498	
" " Havelock 787	
" " " Old Boife 216	5
··· ·· ·· ·· ·· Rolfe 491	
······································	3
	5
Deleton William () . 464	Ł
Ratcliff, John 196	5
Ratcliff, John	Ł
Beniff, Garrett R, Ella B, Elha-	
nan & Catherine 40	5
Richev, Alfred H 19	7
nan & Catherine	0
Robinson, Guy S 45	2
" Joseph P 32	9
- Rolfo Catholic Church	1
M. E. Church & Parsonage 49	7
• Presbyterian Unurch 49	8
Public School Building 49	1
" & Vicinity, Mrs J.J. Bruce 48	9
9 Old Brick School nouse 41	6
" "Bruce & McEwen's	
Bolfe, Old. County Seat View 20	1
COULD HOUSE	9
Russell, Mamie 37	
Russell, Mamie 37 "Michael T 66	5
Comborn George	4
'' George, Mrs 44	
" George B. & Lulu 44	
George, Residence	32
George, Plopeer Resi-	
dence	19
Savlor, Christian M. & Family:	
P Herbert B., William J., Mr.,	
5 Mrs & Calvin B 64	
4 Schoentahl, Hepry 40	
8 Schultz Alva L)2
8 Shaw, Prentice J	96
e eilmong M l	60
Slosson, David 2	16
	16
6 " John, Capt 1	19
3 Snyder, Pearl Savre 3	76
7 Spielman, David 3	61
· · · · · · · · · · · · · · · · · · ·	

*Buelah Avenue: At left, Hronek's store, Fred Southworth's harness shop, J. W. Dougherty's barber shop, S. C. Jones' (blind) drug store, Fred Chalstrom's furniture store, Breitenbach residence, bank of McEwen & Garlock; at right, old Bissell hotel, Burkhalter's (burned 1896) harness shop, W. H. Joner's blacksmith shop, Garlock & McEwen's residence, Record office, L. C. Thornton's office, Court, House,

.

XXIV PIONEER HISTORY OF POCAHONTAS COUNTY, IOWA.

	31
" " Monument	11
Starr, F. M 19	96
State Savings Bank, Rolfe 18	
Stegge, John, H 4"	12
Steinbrink, Carl & Family 64	
Steiner, Rose 44 Stewart, Robert C. & Mrs 55	
Stewart, Robert C. & Mrs 53	
Strong, Dora 69	97
Strong, Dora	
William, Jason, Mary, Myrtle	
Luella	
Strong, Oscar I 50	
Struthers, Robert 16	
" Robert, Mrs 16	38
"William E., Ellen W 48	39
Swenson, Gustave T. & Edith	
Busby	
Swingle, Fred & Mrs 42	
Tabor, Edward B 42	
Tavlor, Emma Pfeiffer 4-	
" Robert W., Rev 46	
Thatcher, Isham C 19	97
Thomas, Henry, Log House, Er-	
roneously Credited to Ira	
Strong	1
Thompson, Cyrus 44	
Thornton, Albert M & Mrs 69	
" Alonzo L. & Mrs. Emily R. 46	
" Alonzo R 30	
" Lottie Tollefsrude 61	
" Lucius C 40	
Times Office, Fonda 28	
Tishenbanner, Frank J 62	25
Tobin, William & Family: Mary,	
Bernhart, Ann, Henry, Will-	

iam, Catherina, Mrs. Tobin	
& Minnie)
Tollefsrude, Christian H. & Mrs. 484	Ε,
" Christian H., Residence 485	5
" Elisha M 616	5
" Hans C. & Mrs 616	5
Tower, Old Church, Jamestown. 123	3 .
Tumble Weed, or White Pig	
Weed (Amaranthus albus 1	
University of Iowa, View from	
the Southeast Corner of the	
Campus, Showing at the Left	
the Medical Building, Old	
Capitol, Library, & Science	
Hall. 60 University, Chemical Laboratory 100	
University, Chemical Laboratory 100	
" Close Hall	
"Medical Hospital 162 "Natural Science Hull 84	
VanAlstine, Sewell	
Vance, Ulyses S	
Wallace, George & Mrs 530	
" John W. & Mrs 464 Weaver, James B 409	
White, Frank 388 "Frank, Poland China Pigs 537	
Whitney, Charles R., Dr., 305	
Wood, Alpheus B. P. & Mrs 248	
"Adelbert S., Residence 581	
". John. Stone Dug-out	
"John, Stone Dug-out 1 Woodin, David M. & Mrs 360	
Wright, Charles G., Rev 524	
"Lew B	
Wykoff, Dollie 376	



INTRODUCTORY NOTE.

"The pleasant books, that silently among Our household treasures take familiar places,— And are to us, as if a living tongue Spake from the printed leaves or pictured faces!"

The gathering of the materials for the following pages has been the work of spare moments on the part of a busy pastor, principally during the last twelve months. The preparation of this volume is an humble effort, undertaken by special request, to place in grateful remembrance the exploits and achievements of those hardy sons and daughters of toil, the pioneers of Pocahontas county, who, seeking and establishing homesteads or abodes in these once western wilds, have developed their material resources, devised and built up their educational and religious institutions and thereby transformed them into a land of plenty, a paradise of beauty, the home of the happy and prosperous.

This history of Pocahontas County has been undertaken with the conviction that such a volume would meet an oft expressed desire on the part of many of the old settlers. At various times in the past leading citizens of the county have prepared, and, in some instances, read on public occasions, valuable papers on the early history of the county or of particular townships, and these have appeared and a few of them re-appeared in the public press of the county, especially in the Pocahontas (now Fonda) Times, the Pocahontas Record and Reveille.

There are yet living, in or near the eastern part of this county, a few of the first residents in it who are connecting links that bind the present with the past; and as one and another of their former number have "gathered about them the drapery of their couch," and been carried to their last earthly resting place the wish has oft been expressed that some one might perpetuate in some suitable and convenient form the story of their early experiences.

The celebration of the fiftieth anniversary of the Statehood of Iowa at Burlington, Dec. 28, 1896, turned anew the public mind of the state to histor-

(9)

ic research and under the impulse of this movement George Sanborn, one of the very first to locate on a homestead in Cedar township (1869), editor and proprietor of the Pocahontas (now Fonda) Times since November 1, 1877, decided soon thereafter to undertake the publication of a brief history of Pocahontas County as a matter of public spirit and called upon the writer to see if he would not be willing to arrange and prepare the copy for publication. This request found us wholly engrossed with other engagements and though our assent was given a few weeks later, months passed before we were permitted to enter vigorously upon the work of gathering the necessary material.

In the early part of the year 1876 Governor Kirkwood issued a proclamation urging all the township officers that year to compile histories of their respective townships to that date, and that they be made a matter of record at the ensuing Centennial anniversaries of that year, in order that they might form a true and accurate basis for future records of advancement and progress. In accordance with this request the history of Grant and Powhatan townships were compiled in an admirable manner, the former by Mr. C. H. Tollefsrude, the latter by Messrs. P. J. Shaw and Thomas L. Mac Vey. An account of the last Indian battle in it, and a brief outline of the general history of the county were prepared at the same time by Wm. D. McEwen, Esq., who, as an officer of the county from 1866 to 1887, with the exception of two years, 1884 and 1885,—a period of twenty years of public life,—had excellent opportunity of doing this work very efficiently.

We would make grateful acknowledgment of the valuable contributions of these gentlemen to the matter contained in this volume and for their very cordial co-operation. Others who have favored us with more recent contributions are, John M. Russell, the complete history of Lizard township: Messrs. Marion Bruce and A. R. Thornton, editors of the Reveille, copies of that papaper containing their own articles on the "Aboriginal Inhabitants" of this country, "Indian Graves and Relics" by Fred A. Malcolm, "The Relief Expedition to Spirit Lake" by A. H. Malcolm and the "Topography of the County" by Lute C. Thornton; Port C. Barron, editor, for files of the Pocahontas Record, April, 1884, to April, 1891, that contained the historic papers, with one exception, of the first three contributors named and a number of others of real value, of which we may note the "Drainage of the County" by the late County recorder, Alonzo L. Thornton, and successful "Fruit Culture" in this section by the late D. C. Williams, nurseryman; Geo. Sanborn for files of the Pocahontas Times from April, 1876, to date, with their numerous articles of historic value, especially McEwen's account of the "Last Indian Battle" and the weekly letters of Hon. J. J. Bruce giving the development of the north-. east part of the county previous to 1884 and an account of the "Swamp Lands" of the county. We would express our obligations also to the county officials for access to the county records, to Hon. Robert Struthers, Swan Nelson, Wm. Brownlee and the many other friends who have so kindly aided us in the work of gathering the materials for this volume in their respective localities.

The work has been embellished with the portraits of nearly two hundred of the leading men and women that have been, or are now, residents of the county, and with many beautiful views of the fine residences and buildings in the towns and rural districts. This feature was not included in the original plan of the work, but is the development of an after-thought on the part of the writer that has had for its object the beautiful setting of some representative of every family of the early pioneers in a place where they might be held in living, loving and grateful remembrance.

The fact that we have been enabled to afford this opportunity to so many persons, and, throughout the entire edition of this work, to insert, in finely printed form by the engravers, the portraits of all those who have entrusted to us the privilege of securing their plate work, and that, too, at rates so nominal as to represent merely the ordinary cost of good plates, has been to us a source of great satisfaction. The ready acceptance of this opportunity of recognition, on the part of so many of those to whom it has been extended, shows that it has been highly appreciated. These illustrations add very much to the attractiveness and permanent value of the volume.

The biographical or family sketches herein contained are confined either to those who have come into greater or less prominence as pioneer settlers of the County, or by dint of their industry, energy and perseverance have made a commendable success in their particular calling, or have specially identified themselves with some public or private interest worthy of grateful mention. No one has paid or promised any consideration for this recognition. The sketches of leading individuals have been prepared to illustrate the achievements of the early settler in a rural district and to convey to others their methods of attaining the highest degree of success in their particular calling. It is believed that interest in these personal sketches will increase as the years go by.

History deals solely with the past and its aim is to preserve the annals of the past and the foot-prints of those who have been leading actors. The leading men of all countries have been those who have best represented the ruling ideas of their times and by the aid of the people, brought them into prominence and success. It is not incumbent on the historian that he should pass judgment upon the persons and the events he reviews, and try them by his own standard; but it is his privilege to trace the origin and development of particular events and if possible, show their influence upon succeeding ones. He should be a careful observer and a correct reporter of the past. Abraham Lincoln observed, "If we could first know where we are and whither we are tending we could better judge what to do and how to do it." Every fact in history has a bearing on the future and to those who are gifted with foresight the history of the past becomes a prophecy of the future.

The loss already of the earliest records of the oldest townships and some others belonging to those more recently organized, together with the fact that a number of others have been kept at times in a fragmentary manner, made it impossible for us to obtain the full succession of officers in the various townships from the township records, the natural sources of information. The effort to complete these lists through two other lines of research involved an expenditure of time and labor that was wholly unexpected.

That this volume might be one of easy and ready reference, the histories of the several townships, including their respective towns, have been arranged in the alphabetical, instead of the numerical, or even chronological order; and the biographies at the end of the volume have been arranged in accordance with the same rule.

In view of the greatly increased size of the volume, due to the insertion

INTRODUCTORY NOTE.

of so many pages of illustrations and a desire on our part to give it a reasonable degree of completeness, its publication has involved an expenditure of funds many times greater than was at first contemplated, and in consequence, the completed volume, instead of being presented to friends as a souvenir, as originally intended by the publisher, will be offered for sale and at a price so reasonable as to place it within the reach of all.

The strictest accuracy has been steadily kept in view in the preparation of this volume, and the highest degree of this, it is trusted, has been attained that could be expected, in view of the loss already of so many of the township records. That it is not free from imperfections we are only too conscious, yet we feel assured it has this advantage, that its value and interest as a record of the past, instead of being lessened, will be greatly increased with the flight of years.

The hope is therefore expressed that copies of this humble volume of pioneer history will be preserved in the home, the school and public libraries of the county, and that it will become the basis upon which the historian of Dec. 28, 1946, the first Centennial of Iowa, will find his record of early events for Pocahontas County.

R. E. F.

FONDA, IOWA, Aug. 1, 1898.

12

.



EARLY HISTORY OF IOWA.

Morro-"Our Liberties we prize and our rights we will maintain."

T.

IIII

LOCATION AND EXTENT.

"Let me sieze the pen prolific, While the muses guide me on, Let me chant the song seraphic Of Iowa, land of corn.'



of Indian origin and signifies "The Beau-

tiful Land" or "Land of Beauty." It figure very nearly resembling a recbecame identified with this section of tangular parallelogram, the northern country from the name of a tribe of and southern boundaries being nearly Indians, who, previous to 1840, occu- due east and west lines and its eastern pied the territory along the Iowa Riv- and western boundaries are determiner. The name of this tribe has been ed by rivers that flow in a southeastperpetuated in the name of this river, erly direction-the Mississippi on the a county and a city of the State, and east and the Missouri, together with the latter was the first seat of the its tributary the "Big Sioux," on the State Government. To this wander- west. The northern boundary is upon ing tribe of Indians must be accord- the parallel of 43 degrees, 30 minutes, ed the discovery of the fact that is now and the southern is approximately

HE name of this beau- manry of Iowa that "This is the place" tiful prairie state, "You ask what land the West, The fairest land of all the West, "You ask what land I love the best, "The From yonder Mississippi's stream Beautiful River," is To where Missouri's waters gleam: 'Tis Iowa, fair Iowa."-Byers.

The State of Iowa has an out-line so richly realized by the sturdy yeo- upon that of 43 degrees, 36 minutes,

the northern to the southern bound- in circumference. ary, not including the small angle at the southeast corner, is a little more form of low pyramids, appear to have than 200 miles, and the extreme width been used at times as burying places from east to west is a little more than for the dead, but the larger ones built 300 miles. The area of the State is 55,044 square miles or 35,228,200 acres.

a part of a great plain situated near the center of the Mississippi Valley and later of the Algonquin and Sioux having a gentle slope to the southeast Indian tribes, is noted for its large where it is only 444 feet above the number of mounds, the work of the level of the sea. The average height Mound Builders. They were located of the whole State is not far from 800 along the rivers and lake banks, and feet, although it is located more than were two to six feet high and fre-1000 miles from the nearest sea coast. Iowa is also centrally situated in the were found in the ramparts there American Republic, its southwest cor- brick built into a regular wall, and in ner being very near the geographical the smaller mounds a very large colcenter of the territory of the United lection of pre-historic implements of States, not including Alaska.

THE MOUND BUILDERS.

In many places, not only in Iowa. but throughout the valley of the Miss- or elaborate as those found in the issippi and its tributaries, the Ohio Ohio Valley, but they present the and the Missouri, there may yet be same characteristics and in them are seen the remains of the works of an found the evidences that they were extinct race of men who seem to have erected by the same people. They are made advances in civilization far be- scattered over the entire State and yond the tribes of the red men dis- are of two classes, elongated or oval, covered here by the first European and round. The former are in some adventurers. These remains consist instances 600 feet in length and are chiefly of mounds of earth, or of earth and rock, sometimes in the form of pyramids, but frequently in the form of ramparts that enclose areas of greater or less extent, and that have manifest regularity and similarity of form. The walls or ramparts of these enclosures vary in thickness and height and sometimes enclosed areas that ranged from 100 to 400 acres. They were usually placed upon elevations or upon the banks of streams and the area enclosed sometimes bore no proportion to the relative labor bestowed on them. In the State of Ohio, where it is estimated there are tain the remains of human beings, the 10,000 of them, in one instance an area fairly preserved parts of skulls and of not more than 40 acres is enclosed

north latitude. The distance from by circular mounds a mile and a half

The smaller mounds, having the in the form of a hollow square or circle must have served either as tem-The whole state may be regarded as ples for worship or castles for defence.

> Wisconsin, the meeting grounds quently two hundred feet long. There copper.

MOUNDS IN 10WA. *

"The mounds in Iowa are not so large usually flat on top, resembling those found in Mexico and Central America. Their height varies from two to thirty feet, those of small area being usually the highest, and in some instances they have contained stone sepulchers or vaults for the dead.

A considerable number of these mounds are scattered along the valley of the Des Moines river the and are usually found in groups. There are several on the banks of Lizard creek in Webster county and others in the vicinity of Fort Dodge. Some of the latter when opened were found to con-*Reveille.

teeth, together with pieces of charred of the Iroquois and other tribes, whose wood and ashes. Others in this vi- language is still widely spread among cinity appear to have been fortifica- the Indians, advanced from the Northtions; they are built of earth, and West to the Mississippi, they found on their arrangement discovers consider- its eastern side a great nation more able knowledge and skill in the use of civilized than themselves, that lived the strategic art for self-defense.

coon river, near Sac City, there is a the Lenni Lenapi leave to pass through group of eight that range from two to their territories to seek an eastward six feet in height and from thirty to ninety feet in diameter. Along the ously attacked them while crossing Little Sioux river there are a number the river. This conduct gave rise to of them, especially in Cherokee coun- inveterate hostilities in the end of ty, and in these there were found which the fierce and war-like Indians pieces of ornamented pottery. In others in Woodbury county earthen pots and jars were found covered with hieroglyphics, or figures, and many of them appear to have been glazed."

THEIR BUILDERS.

In view of the number and extent of these mounds, it must have required the labor of a numerous population that had both the leisure to undertake and the energy to carry to completion, operations so vast. The question therefore presses, to what people must we ascribe the construction of these vast works? They cannot with certainty be attributed to the ancestors of the North American Indians. for they never made any use of them. and their disinclination to work, especially in the ground, has ever been proverbial. They had even lost the story of them. Neither can they be attributed to the early Norwegian Colonists of Iceland and Greenland of the Ninth Century, for they were few in number and seem never to have passed westward of the Alleghanies.

which we have alluded, and similar of extinct mammals have been found ones found in other parts of the in Missouri, Kansas, near Natchez, American Continents, no trustworthy New Orleans, in the Florida reefs and information has come to us in regard in California. Some of these have to these Mound Builders, save a curi- been referred to a very distant period ous tradition through the Iroquois ranging from 10,000 to 50,000 years. tribe to the effect that when the

in fortified towns and cultivated the On the second bottom of the Rac- ground. This people at first granted settlement, but afterward treacherovercame and forced southward the Mound Builders, thereby acquiring their lands, but none of their refinements or arts. This tradition, though imperfect, is not wholly improbable, and is likely to be all that we shall ever learn of the people who built the mounds that now excite our surprise.

> The origin of the aboriginal population of America is a problem that yet remains to be solved. In Europe it is known that man was in existence at a very remote period; and there are some facts that lend some support to the view that man has been a resident of America for many centuries. Portions of the human skeleton and fragments of human handiwork, associated with the bones of mammals which now have no existence, have been found under circumstances that imply great antiquity. In most instances, however, it is not certain that these relics are of the same age of the deposit in which they have been found.

Human skeletons and bones in a fos-Beyond the works themselves to silized state or associated with bones

The histories of these communities Lenni Lenapi the common ancestors generally agree that civilization was peared as strangers amidst the people vading tribes there was one that subalready in possession of the country. sequently rose to high importance, Hence the question has a two-fold as- namely, the Aztecs, or Mexicans proppect, namely, the origin of the earliest er, who, living at Atz-lan, a country uncivilized as well as that of the earliest civilized tribes. It is possible, as the traditions suggest, that people have arrived upon the shores of America from different quarters and at different times.

EARLIEST AMERICAN CIVILIZATIONS.

In relation to this subject, it will no doubt be of interest to note that the earliest American civilizations are those of Yucatan, Peru and Mexico, including the intervening points along the line of the Andes.

TOLTECS IN MEXICO.

On the testimony of Humboldt and others, the history of Mexico is traced as far back as the year 544 of our era, when the Toltecs left their original location (Chic'-o-moz-toc) far to the north or west, and, after a long journey, in the year 748 invaded Mexico which was then occupied by wandering hordes. About the year 895 a very formidable rebellion occurred and one of the chiefs leaving the country with a few chosen attendants founded a stituted by Christ, namely, the comnew Toltec Empire further north, the munion and baptism, the latter by ruins of which are yet seen near the city of Pueblo. This Toltec population later penetrated further south, but after the lapse of a few centuries, annals were kept by means of hierohaving been reduced by famine, pesti-glyphics, or picture writing; the year lence and unsuccessful wars, disap- had 365 days, divided into months, peared from the land as silently and and of the twelve signs of the Zodiac, mysteriously as they had entered it.

After the fall of the Toltec Empire tures or designs there commenced the great movement those in present use. of the northern tribes toward the south, a movement that continued western or northwestern origin and through the 11th, 12th and 13th Cen- their physical features, such as their turies. This movement consisted of reddish complexion, approaching a cina succession of migrations, and its namon color, their straight glossy hair, starting point appears to have been in high cheek bones, eyes obliquely di-New Mexico and California, which re- rected towards the temples, narrow gion was evidently the seat of a semi- forehead and prominent nose, all simi-

introduced by persons who first ap- civilized Empire. Among these indescribed as being surrounded by water, and where the usual occupation of the people was that of boatmen and carriers of wood, (believed to have been Lower California,) commenced their journey to Mexico in 1090, reached Chic'-o-moz-toc, the original home of the Toltecs, in 1116, An-a-huac in 1177, and laid the foundation of the city of Mexico in 1325. The series of Mexican Kings that commenced in 1352, was continued through eight monarchies to Montezuma, who, in 1519 surrendered to Cor-tez.

> Prescott in the "Conquest of Mexico" calls attention to the following, among other points of resemblance, between the Aztecs and the nations of Europe, as indicating their European origin.

> 1. Their traditions and religious usages; the former including a reference to a great deluge that a man and his wife, together with a dove and some pairs of animals, survived, and the latter, the use of the Sacraments intouching the head and lips of the infant with water.

> 2. The analogies of science. Their eight were represented by creaidentical with

> 3. Their own traditions point to a

lar to the inhabitants of eastern Asia, confirm these traditions.

INCAS OF PERU.

Humboldt, in speaking of the ancient empire of the Incas of Peru, more extensive than Mexico since it occupied a seacoast of 2500 miles in extent, says, "Although they had no money, and no knowledge of iron or glass and no animals fitted for draught, yet they had utensils of copper, and, like the ancient Egyptians, they understood masonry and mechanics sufficiently to dress and move stones thirty feet in length into the walls of their fortresses, and their architecture displays a remarkable uniformity not only of style but plan. The ruins apparently of immense structures, never completed, exist on the southern shore of lake Tit-i-ca-ca that appear to have been erected by powerful sovereigns with unlimited command of labor, and their unfinished state seems to indicate the overthrow of the government that conceived them and which must have held sway over the whole of this lost, pre-historic empire.

According to their traditions, about the year 1000 of our era Manco Capac, with his wife and sister Mama Ocello, persons of majestic appearance, appeared as strangers on the banks of lake Tit-i-ca-ca and announced themselves as "Children of the Sun" sent by their beneficent parent to reclaim the tribes living there, from the miseries of savage life. Their injunctions, addressed to a people who probably worshiped the god of day, were listened to by a few who settled around them and founded Cuzco. By degrees the surrounding tribes were induced to renounce their wandering habits and give attention to agriculture and religion. Huay'-na (woi'-na) Capac, the twelfth in succession from America, however, if the native trathe founder of the dynasty, occupied ditions are to be credited, originated this throne when the first party of in Yucatan and the neighboring dis-

the empire was then still in a state of progress.

The following points of resemblance between these ancient people and the people of China, as suggestive of a Chinese origin, have been noted.

1. In both, the emperor assumed the title of the "Father of his people" and affected to have sprung from ancestors, who sprung from heaven like the "Children of the Sun."

2. Both extended an ostentatious patronage to agriculture by celebrating an annual festival in its honor.

3. Both constructed roads for the use of pedestrians and erected storehouses or places of refreshment at proper distances, on precisely the same plan.

4. The bodies of the dead, instead of being interred, in both were placed on the ground and a tumulus or mound raised over them.

5. The Peruvians made coarse pottery, an art in which the Chinese excelled.

6. Both built suspension bridges. made of ropes, over deep ravines. This is a remarkable coincidence as these suspension bridges have been found only in China and the neighboring country of Thibet.

7. Both, while displaying a little taste in agriculture, had the power of cutting and moving immense masses of stone and the same uniformity of style pervades their structures of every size and description.

These and other points of similarity, that might be named, suggest that the ancient Incas, the Mound Builders of Peru, had been imbued with a civilization by persons who derived their ideas from China.

YUCATAN.

The earliest traces of civilization in Spaniards visited Peru in 1520 and tricts in Central America, where it is wearing long flowing garments arriv- ury and for a period of 200 years foled in large ships about the year 955 B. lowing, Greenland was neglected and C." They found the whole of the forgotten. But when the first persons country from Darien to California arrived in Iceland and Greenland they "occupied by a barbarous people who found these most northern parts of used the skins of wild beasts for America already inhabited by the clothing, caverns and huts made with Es'-ki-mo, or, as they called thembranches of trees for shelter, and wild selves the ln'-nu-its which signifies fruits and roots with raw fish for "The People." food." Vo-tan', it is said, wrote an account of the origin of the Indians and facts above stated, must have and of their immigration into Amer- been known to the barbarous tribes of ica, attempting to prove "that they eastern Asia for hundreds and even were descendants of Imos of the race thousands of years, and it is singular of Chan, or the Serpent." The forest that it should have been visited by covered ruins of Mexico and Central one of the most enterprising nations America present so many different of northern Europe five centuries bearchitectural styles that it seems very fore the time of Columbus without probable they were built at different awakening the attention of either the periods of time and by people of dif- statesmen or philosophers. ferent civilizations.

and was colonized in 874; and that were much further advanced in civilland had been occupied by the Irish ization than the red man, known as Culdees, a monastic order, many years the North American Indian. Their before. Red Erik, a resident of Ice- numerous fortifications suggest that land, arrived in Greenland in 986, a they resisted the encroachments, but colony of Norwegians settled there were unable to cope with their ferosometime was introduced and Arnold appointed the ruins of the immense temples, the first bishop in 1126, a stream of monuments, highways and other asemigration set in and in 60 years 4000 tonishing achievements of engineerhomesteads had been occupied, and in ing skill found in Mexico, Central 1261 a form of colonial government America and Peru, are the handiwork was established there under Hakon of these same Iowa Mound Builders Hakonsen, King of Norway. This developed to a higher degree of prosettlement of Norwegians became ex- ficiency.

said, "Vo-tan' and his companions, tinct about the end of the 15th cent-

America, in view of the traditions

These mounds, and the things found Iceland was discovered about 860 in them, indicate that their builders afterward, christianity cious invaders. It is believed that

THE INDIANS OF IOWA.

TT.

THE INDIANS OF IOWA.

"Such of late Columbus found the American, so girt With feathered cincture; naked else, and wild Among the trees, on isles and wooded shores."--MILTON.

TWO GREAT NATIONS.



ters, game became very plenty. The Texas. Indians who relied upon the chase for

region, the Algonquin or Delaware quins from the east seem to have outstock that embraced the Delawares, flanked the Sioux and began to oc-(sometimes called Lenni Lenapi,) the cupy that part of Iowa that lies south Chip'-pe-was, Shaw'-nees, Ottawas, of a line extending from the mouth of Pot-ta-wat-tamies, Nar-ra-gan'setts, the Iowa river in Louisa county, to Illinois, Pow'-ha-tans, (a confederacy the mouth of the Big Sioux near Sioux of thirty-three tribes) Sac and Fox City; and the Sioux occupied the terand other tribes to the number of ritory north of this line. thirty or forty. All of these spoke dialects of the same language and occupied the territory that extends on Iowa soil by the Chippewas from from the upper Mississippi to the At- the Lake Superior region, the Sac and lantic, and from South Carolina as far Fox tribes from the vicinity of Green north as Hudson's Bay. From the Bay, Wisconsin; the Ottawas and Potnorthwest there came a more sayage tawattamies from the country south horde known as the Sioux (Soo) or of the Great Lakes, and the Illinois Dakota (allies as they called them- from the Illinois river district. selves) families that included the Dakotas proper, the Assiniboin (rebels tribe that ranged formerly over most because they withdrew from the con- of Michigan, Wisconsin and Minnesofederacy about 1600 and settled in the ta and were constantly at war with Assiniboin river district,) the Win-ne- the Sioux and others of their neighba'-goes, (parent stock of the Iowas, bors. They took sides with the Eng-

URING the occupan- has, Osages and other tribes of the cy of this territory lower Missouri district,) and others by the mound build- whose domain extended over the westers, who were an agri- ern prairies between the Mississippi cultural or shepherd to the Rocky Mountains and from the race rather than hun-Sas'katch'-a-wan to the Red river of

These two great streams of savages a livelihood, learned of these delightful came first against each other in the hunting grounds and took possession. valley of the upper Mississippi and There came from the St. Lawrence then turned southward. The Algon-

I-THE ALGONQUINS.

The Algonquins were represented

The Chippewas were a powerful Kansas, Quappas or Arkansas, Oma- lish in the Revolutionary war of 1776 ing progress in civilization.

the Iroquois, (at one time the most powerful confederation of Indians on the American continent and sometimes called the ""Six Nations,") bevond the Mississippi only to be forced back a little later by the Sioux. They then settled near Mackinaw, Michigan. They aided the French in their war with Great Britain in this country, known as the French and Indian War of 1754, and aided the English in the Revolutionary War. The tribe has been reduced to a mere handful and they have been moved to Indian Territory.

The Pottawattamies were driven from Michigan into Wisconsin by the Iroquois. They were allied with the French in their wars against the Iroquois and participated in the Indian conspiracy led by Pontiac, chief of the Ottawas, who besieged the city of Detroit for eleven months in the year 1769. In the wars of the colonists with Great Britain they aided the latter. In 1838 most of them were removed to a reservation in Kansas. Most of these became citizens and abandoned the tribal relation. Of the others, some are in Kansas, some in Indian Territory and the remainder became wanderers.

The Sac and Fox tribes were united about the beginning of this century. They originally occupied the southern part of Wisconsin, especially the Fox river district, and also the Rock river district in Illinois. In 1832 they were conducted across the Mississippi and has been the most powerful of all the united with the Iowas. A little later all were removed to the Sac river dis- chiefs and warriors of this tribe have trict, Missouri, but subsequently were been noted for their "fine physique, located on special reservations, one in great personal courage and great skill Indian Territory, the other in Tama in warfare." Though slow to adopt Township, Tama County, Iowa, The civilization their intellectual powers

and again in 1812. They number at latter is a part of the original huntpresent about 20,000 and are located ing ground of the Iowas. These Inon thirteen reservations in the above dians number about 450, and this year named states and are making gratify- (1898) have harvested for their own support, 1,000 bushels of wheat, 2,000 The Ottawas in 1650 were driven by bushels of oats and 20,000 bushels of corn.

11-THE SIOUX (SOO) OR DAKOTAS.

The Sioux or Dakotas, the other great family, were represented in Iowa by the Dakotas proper, from the upper Mississippi region, the Winnebagoes from the country west of Lake Michigan, the Iowas identified with the Iowa River district, and the Otoes (now united with the Missouries,) the Omahas, Sissetons and Yanktons.

The Omahas after a fatal visitation of small pox that greatly reduced their numbers, wandered westward to the Niobrara river and together with the Otoes have been located on reservations in eastern Nebraska.

The Yanktons in 1803, when Lewis and Clark made their remarkable tour of discovery through the northwest, were found in northwest Iowa. The description given by them of these Yanktons is that they were "strong, well-proportioned, bold and dignified." They found a brotherhood among them consisting of a chosen few, the bold, athletic ones, who vowed they would never say die or give up a purformed, for anything. 'They pose camped and held their pow-wows separate from the balance of the tribe. In council their word was law. While making a trip to the Black Hills they met the Kites, and eighteen of the twenty-two that formed this brotherhood, licked the dust in an engagement that ensued.

The Sioux nation, for many years, Indian tribes of North America. The compare favorably with those of most French in their early wars with the other tribes. Their number at pres- English, and the latter in the time of ent is about 40,000, divided into twen- the Revolution and the war of 1812. ty-one sub-tribes that are more or less independent of each other. Their vious, or about the time of their rereservations include 108,450 square moval to Iowa, seceded from the Conmiles and they range over most of the federacy of the Sioux and became the unsettled portion of the Dakotas, east- allies of the Sac and Fox tribe. This ern Montana and north-eastern Wy- placed them on bad terms with the oming.

the first, been one of war, and their trespassing on each others' hunting name a terror to their Indian neigh- grounds afforded pretext for continued bors, as well as to the whites. In war between them. To remedy this their progress toward the east they difficulty, on the 15th of July, 1830, the encountered the Chippewas, who at United States Government entered that time formed a tribe sufficiently into a treaty with the above named powerful to cope with them. After a tribes by which each of them ceded long continued warfare with the to the Government a strip of land Chippewas they were driven back into twenty miles in width along their line Minnesota.

ments along the Little Sioux river in this state committing depredations at first, but murder at Lake Okoboji and vicinity, known as the Spirit Lake Massacre. Again in 1862 the bands in Minnesota fell upon the white settlers and a terrible massacre ensued. As a result of these outbreaks they were placed on reservations in the Dakotas.

The bands inhabiting the country "Far from the tumult fied the roe, farther west were in a state of almost constant hostilities with the whites until 1877 and the protection of the border settlements required almost constant presence of large bodies of troops. In 1875 and 1876, the chief, Sitting Bull, at the head of a large body of warriors maintained a successful resistance against all the troops had been known from the earliest days that were brought against him of exploration by the French, and had and finally escaped across the bound- attracted a mining population of conary line into the domain of Canada siderable extent. The encroachments with the bulk of his followers.

advent of the whites, formed the van- sult the entire lead region was ceded guard of the eastward migration of to the government and the Indians the Sioux and were found in the vi- agreed to occupy the territory west of cinity of Winnebago Lake and Green the Mississippi. Bay, Wisconsin, They also aided the

The Winnebagoes, some time pre-Sioux, their neighbors on the north, The history of the Sioux has, from in the northeastern part of Iowa, and of division from the Mississippi, (vi-In 1857 a band invaded the settle- cinity of Prairie du Chien,) in a southwesterly direction to the mouth of the Boone or head waters of the Des Moines river. This strip, forty miles in width, was called the "neutral ground" and both parties were to have the privilege, in common, of hunting and fishing upon this broad division line.

THE BLACKHAWK WAR.

Close in her covert cower'd the doe,

Till, far beyond her piercing ken, The hurricane had swept the glen."

For a number of years previous to 1825 the Winnebagoes and their neighbors, the Sac and Fox tribe, had possession of and worked the lead mines in southern Wisconsin. These mines of the whites led to hostilities with The Winnebagoes at the time of the the Winnebagoes in 1828 and as a re-

These Indians were reluctant to

leave their villages and the hunting grounds they had occupied for several generations, and their removal by the by the Black Hawk War of 1832.

chief of the Sac and Fox who aided the British at Detroit in the War of 1812, and, until he was completely subdued, never had a friendly feeling toward the government of this country. The principal village of his tribe was located on the Rock River, three miles above its mouth or near the present city of Rock Island.

Having been removed to Iowa in 1831 without his consent, in the spring of the following year he re-crossed the Mississippi with a band of 200 warriors and on May 14, 1832, won a victory over the first force that was raised against him. But in three different engagements with United States troops at Galena, June 24th, at Blue Mounds July 21st, and a little later near the Mississippi, he was defeated and his power completely broken. He fled but was captured by the Winnebagoes and delivered to the government. After an imprisonment in Fortress Monroe for a year, he was taken to several of the principal cities of this country that he might see the folly of contending against the whites. When released to go to his countrymen, he was deeply moved, as he passed the village where he was born, where he had lived so happily, and where he hoped to die, for he found it occupied by another and himself a wanderer. He passed the remainder of his days with his tribe in lowa, and died in 1849.

SIOUX OUTLAWS.

chief. This was an unnecessary lux- east part of the state. The early setury with them until they had deal- tlers tell of battles fought by them at ings with the British which required various places, as at Adel, Mud Lake, a spokesman and Wah-ba-shaw was Hamilton county, and along the banks the first to hold this position.

the other families of Indians in customs, language and almost everything. Schoolcraft, the great Indian authorgovernment was immediately followed ity says, their feasts, sacrifices, burntofferings and supplications to the Black Hawk was a brave and noted Great Spirit, etc., remind him of similar customs and observances among the Asiatic tribes before the Christian era. Another authority claims they have descended from the Tartars of Asia. They have often been alluded to as the Arabs of Western America and their fondness for war has been proverbial.

> When the cabin of the white settler began to break the monotony of the prairies of northern Iowa this tribe sought less molested hunting grounds in Dakota and Minnesota, but a band of Sioux outlaws, chiefly from the Sisseton tribe continued to roam over this section of country. Having murdered an aged chief, they had been expelled from the main tribe, but had drawn strength from other tribes until they numbered about 500 at the time when settlements were first made in Webster, Cherokee and Woodbury counties. They were then under Sidom'-i-na-do-ta, (Two-Fingers) and as wanderers moved from place to place without regularity. As Pocahontas county was slow to receive settlers, they spent much of their time in this county.

These Indians were in league with another band of desperadoes, who resided along the St. Peter's river in Minnesota, of whom Young-Sleepy-Eyes was the chief. These two bands lived in a state of almost constant outlawry upon other tribes and sometimes united in waging war against the Pottawattamies in the southwest, The Sioux, in an early day, had no or the Sac and Fox tribes in the southof the Cedar, Skunk, Iowa, and upper They were entirely different from Des Moines rivers, and Pilot Creek

in Pocahontas county.

INDIAN BATTLES. *

"The battle at Adel occurred in the year 1841, at which time the Sac and Fox tribe was encamped in the vicinity of Des Moines. A party of twenty-four Delawares who were returning from Nebraska to visit the Sac and Fox tribe, with whom they were on friendly terms, were followed by a band of these Sioux, overtaken in the vicinity of Adel and in the bloody conflict that ensued, there fell twentythree of the former and twenty-six of the latter. The only Delaware that survived through concealment in the grass, hastened to the Sac and Fox village, related the terrible fate of his companions and immediately five hundred warriors under Pa-she-ta-ho, then eighty years of age, mounted their ponies, started in hot pursuit of the ruffians, and, overtaking them about 100 miles north of Adel, completely routed them, killing many, and sustaining a loss of seven of their own number.

Another battle that occurred six miles north of Algona on the east branch of the Des Moines river is of historic interest. When in 1869 A. R. Fulton visited this spot he found "portions of skeletons mercilessly indented with tomahawk marks, and other relics of the battle." His account of the battle is in part as follows: "In April, 1852, a portion of the Musquakie (Fox) tribe, then and still residing in Tama county, under the leadership of Ko-ko-wah, went north by the way of Clear Lake to what was then called the Neutral Ground. While encamped at Clear Lake, their scouts brought information that a band of their old enemy, the Sioux, were encamped over on the east branch of the Des Moines. Koko-wah with sixty warriors proceeded

*Reveille, Feb. 20, 1896,

night and concealed themselves in the timber, a mile above the Sioux encampment, where, unperceived, they learned the exact position of the enemy.

In the morning, after many of their warriors had gone on a hunt, they swooped down upon the unsuspecting Sioux when they were not prepared to make a successful resistance. For a short time the conflict was desperate, but the advantage was all on the side of the attacking party. and the Sioux were completely vanquished. Sixteen of them were killed, including some women and children. The Musquakies lost four braves. They charged into the village after the first fire and a noted warrior was killed by a squaw, who sent two arrows through his body. But few of the Sioux warriors escaped and all their dead were left unburied. After the fight the Musquakies hastily returned to their village in Tama county."

Si-dom-i-na do-ta's band was engaged in battle with the Pottawattamies at Twin Lakes and on the South Lizard, where they were victorious and the war between these two tribes was at an end in Iowa.

We next hear of this notorious band of Indians in 1848 in Webster county, a short distance south of Fort Dodge. where they notified a party of surveyors who were establishing a correction line across the state, not to go west of the Des Moines river as that was their territory. After serving this notice they departed and the surveyors continued their work, but when they had proceeded a short distance west of the river the band returned and surrounded the surveyors. They broke their instruments, stole their horses and provisions, and destroyed their landmarks, thereby convincing them they had better go no further into their to attack them. They arrived in the territory. After this, Si-dom-i-na-dotas' band again comes into notice by

reason of their frequent robberies of the state; thence to the high lands the new-comers who had located above between the waters falling into the Boone and were waiting for the new Missouri and Des Moines, passing to lands west of the river to be opened said highlands along the dividing for settlement or purchase. The military post at Fort Dodge was opened in 1850, the time had come for the advancement of the whites and these outlaws could no longer prevent the occupation of the territory by them."

WESTERN IOWA INDIAN TREATY.

Western Iowa was ceded by the Indians to the United States on July 15, 1830. The Sac, Fox, Western Sioux, Omaha, Iowa and Missouri Indians sold this large tract of land to the Government and in consideration therefor, they received as follows: Sacs, \$3,000; Foxes, \$3,000; Sioux, \$2,000; Yankton and Santee bands of the Sioux, \$3,000; Omahas, \$2,500; Otoes and Missouris, \$2,500; total, \$16,000. This amount was paid to the Indians in annual installments for ten years, and provision was made for farm implements for the Indians and schools for their children.

This treaty was negotiated and completed on behalf of the Government by William Clark, Superintendent of Indian Affairs, and Col. Willoughby Morgan, of the first United States Infantry. The boundaries described in the treaty were as follows: "Beginning at the upper fork of the Des Moines river, and passing the sources of the Little Sioux and Floyd rivers, to the fork of the first creek that falls into the Big Sioux river, or Calumet, on the east side; thence down said creek 1853 the troops were unwisely removed and Calumet river to the Missouri river, thence to the Missouri state inaugurated a reign of terror among line above the Kansas; thence along the settlers as far east as the Cedar said line to the northwest corner of river.

ridge 1 between the · L forks 11 of Grand river; thenced along the highlands that the form the dividing ridge, separating the waters of the Missouri from those of the Des Moines, to a point opposite the source of the Boyer river, and thence in a direct line to the upper fork of the Des Moines river, the place of beginning."

This treaty went into effect on February 24, 1831, by proclamation; and the settlement by the whites began at once, though at first but few families had the daring to take up their homes in this wild country at that time.

At the time of this sale western Iowa abounded in buffalo, elk and deer, and the streams abounded with fish. The Indians lived off the game and were loath to give up their fine hunting. grounds. They made : no further claim to the lands after the treaty, but there were frequent outbreaks of the different tribes, and several times it became necessary to call the Federal Troops to the assistance of the organized companies of pioneers. Reservations were set aside for the Indians, but it was with considerable trouble for many years that they were kept within bounds.

The location of troops at Fort Dodge in 1850 awed the Indians in the northern part of the state and settlers east of the river were not molested, but in and the Indians very soon afterward

TTT.

THE SPIRIT LAKE MASSACRE AND PRELIMINARY EVENTS.

"Westward the Star of Empire takes its Way."

I-REMOVAL OF FORT DODGE MILITARY POST.



HEN the at Fort

miles on the west side of the Des James B. Williams and John M. Hef-Moines river to a region which at that ley, and one family, that of Wiliam date was as yet comparatively unex- Miller, besides himself. plored, an Indian territory. Although they were occasionally seen on the Indians became more impudent and opposite side of the river, apparently annoying in their depredations, and to observe the movements of the for the protection of the frontier settroops, it was nearly nine months be- tlers, who now began to arrive in confore any intercourse could be had with siderable numbers, Governor Hempthem. By the treaty of 1851 they stead, in 1854, and also his successor ceded the last of their lands in Iowa to Governor Grimes, empowered Major the Government, but as in the case of Williams to keep them in check, and previous treaties, they were permitted to raise men for this purpose if necesto occupy them for hunting and fish- sary. The roving bands that inhabited ing until the arrival of white settlers this portion of Iowa became very upon the domain thus ceded. In 1852 friendly to the Major, his word to them some robberies were reported on the was law, and he succeeded in keeping Boyer river and a detachment of them peaceably disposed until Henry troops from Fort Dodge overtaking Lott, a desperate character of Webthe culprits, held Ink-pa-du-ta and Um-pa-sho-ta, two of the chiefs, a i-na-do-ta, chief of the Sissetons or few days, until the stolen property was returned.

In the summer of 1853 the garrison at Fort Dodge was transferred further north to a new post on the Minnesota river in Minnesota. On the removal of this garrison, Major William Williams, who had been a member of it, remained, and in partnership with

military John Lemp, purchased from the state post was established of Iowa the section of land on which Dodge in the garrison had been stationed; and 1850 the Indians de- in March of the following year, 1854, serted the east side, platted thereon the town site of Fort and the majority of Dodge, at which time, there were on them fell back from ten to twenty the ground, only two other men,

> After the removal of the troops the ster county, waylaid and shot Si-dom'-Sioux out-laws, and murdered his squaws and children.

II-MURDER OF SI-DOM'-I-NA-DO-TA.*

"Twas not as when, in rival strength, Contending nations meet,

Or love of conquest madly hurls A monarch from his seat.'

"Henry Lott, as the first settler, *Centennial History of Webster county.

county near the mouth of the Boone Indian chief, had left for parts unriver, where in 1846, he was found by known. At a coroner's inquest, the the pioneers "selling whiskey to the jurymen being Indians, the children Indians, stealing their ponies and so testified and the jury so decided, running them off to the south." In that the chief and his family had his dealings with the Indians he was been murdered by Lott and his son picious of him, threatened his life, and port became current that Lott had his cabin, but did not meddle with his to the Pacific coast. family. His two sons, fearing for the safety of their father, followed him, view of the fact that Lott had not became lost, separated, and one was been captured and punished, the frozen to death near Elk Rapids. In November, 1853, he and his son began to occupy a claim near Lott's creek in Humboldt county and laid in as a winter's supply-three or four barrels of whiskey and some goods, as he said, "with a view of trading with the Indians."

In January, 1854, Lott and his son went to the camp of the old chief, Sidom-i-na-do-ta, who was then living on the creek a mile west of Lott's cabin, and telling him there was a drove of elk feeding on the bottom lands, induced the old Indian to mount his pony and go with them. Lott and his son followed, and when a safe distance from his camp, treacherously shot and killed him, and that night, disguised as Indians, attacked the chief's wife, his mother and six children, and murdered all but two, a little girl aged ten, who hid in the bushes, and a boy cabin of a settler by the name of Dickof twelve years, whom they thought erson on a begging expedition and seethey had killed, but who regained con- ing a handsome rooster, a young redsciousness and recovered."

were discovered about ten days after over the grindstone, broke it to pieces the tragedy by a party of Indians, liv- and started off with the largest piece ing on Lizard creek, who, starting to of it. Dickerson followed him, jerked hunt, called on their way and expected the grindstone away, sent the Indian to see their friends. They found the sprawling on the ground and when he little boy and girl and reported the rose knocked him insensible with a affair at Fort Dodge. The settlers, piece of the grindstone. The Indians on making an investigation, found demanded \$100 in reparation, but were also that the cabin of Lott had been for the time appeased by Mrs. Dickerburned and that he and his son, son giving them what money she had

erected the first cabin in Webster taking with them the pony of the so unfair that they finally became sus- (or step-son?). Subsequently the rein the winter of 1846 drove him from been killed on the plains on the way

> After this outrage, and especially in Indians became sullen and suspicious, and in fact behaved in such a manner as to cause all the settlers to fear that they would retaliate on the whites. For some time they threatened the whites with destruction if they did not capture Lott and give him up to them. The only course possible was to promise them he should be taken and continue manifest efforts to capture him until they had time to prepare for defence.

III-THE GRINDSTONE WAR.

About this same period, an incident of real interest occurred in the vicinity of Clear Lake that finds a place in the annals of that period under the title of the "Grindstone War," that led to the abandonment for a time of the frontier and spread alarm far into the settlements.

A party of Indians were passing the skin in chasing it around the premises The murderded chief and family in the effort to capture it, knocked

(\$6.00), some quilts and other articles. releasing prisoners from their impreg-

Clear Lake, Mason City and vicinity, rejoicing and a desire to gambol even to the number of twenty-five, mounted and well armed, determined to 1856, and the return of those who had drive the Indians out of that section. The latter awaited the onset until they were within gun-shot, when the chief advanced with a flag of truce in one hand and a great pipe-the pipe of peace-in the other. The articles received of Mrs. Dickerson were returned, the pipe of peace was mutually smoked; but the treaty so unexpectedly made did not allay the fears of the settlers, all of whom were seized with a panic soon after and fled for a short time as far east as Nora Springs.

IV-OTHER EVENTS. *

"In the summer of 1855, settlers began to push their way up both branches of the Des Moines river and the Lizard fork from Fort Dodge. Their pre-emptions were made where groves dotted these streams, that timber might be obtained for erecting rude homes and for fuel. The foundations of many pioneers' homes were made that season, though a majority of the founders did not remain, but returned with their families and effects the following spring to make their permanent homes. It was during this influx that Pocahontas county received its first settlers. Some settlers, more venturesome than others, journeyed along the Lizard to its headwaters, crossed over to the Little Sioux and located their claims at or near what is now Sioux Rapids.

The winter that followed was one of remarkable severity, but with the return of the warm spring sun and the disappearance of the snow there came those conditions that were so peculiar to this section in early days. Spring in those days came as a pardon from the Great Executive of the Universe,

*By A. H. Malcolm, a resident of Clinton Township. a reprint from the Reveille, March 19, 1896.

The day following, the settlers at nable walls of snow, causing general as the lambs. Such was the spring of visited the country the previous summer, together with the new-comers. inaugurated a veritable boom.

> This was the year when settlements were made in northwestern Iowa on a permanent basis. From every patch of timber along the streams came the sound of the axe as it was sturdily plied in felling timber for the log cabin, or in cutting crotched poles with which to make a shelter for a few cattle. It was during this summer that the banks of the beautiful Iowa lakes, known as Spirit and Okobojis, became dotted with a few cabins. It was late when these settlers arrived, and with hard work they barely had time to erect their homes before a winter set in that was a winter, indeed. Northwestern Iowa had become generally settled this season, and yet during the severe winter the settlers were as isolated as if separated by mountains of granite.

> During the time of these settlements, Ink-pa-du-ta's band of Indians occasionally made their appearance and usually frightened timid settlers, but no general scare was inaugurated. The greater part of their time was spent on the plains of Dakota, whither they had followed the buffalo and other game. In February, 1857, this band of Indians appeared on the Sioux in the northwestern part of Woodbury county, and a quarrel was precipitated with the whites, but with no serious results. The Indians claimed to be on a hunting expedition, but doubtless their real object was to beg, rob and plunder. They were sullen and abusive as they passed up the Little Sioux, and doubtless the lives of several families were saved by the exercise of forbearance.

In Buena Vista county they robbed

fully abused a family by the name of three young men, Dr. Harriot and Weaver. In Clay county, near the Messrs. Granger and Snyder. In the present town of Peterson, their out- judgment of Mr. Gardner, who had rages on two families-Mead and Tay- learned something of Indian character lor-were even more bold and villian- by his experience with them while livous. Finally, on March 7, they reach- ing at Clear Lake, there was ed the Okoboji Lakes, when their longer any doubt as to the hostile purpent up savagery became an insatiate pose of the Indians. The situation was thirst for blood. They had found hastily discussed, and at the request their rich hunting grounds pre-empted of Mr. Gardner, the two young men at and no doubt felt that they were his home, Luce and Clark, started for being driven to the land of the setting the homes of the other settlers to notify sun. Ink-pa-du-ta, brother and suc- them of the danger and summon them cessor as chief of Si-dom-i-na-do-ta, to the home of Mr. Gardner for mudoubtless saw an opportunity to strike tual defence. They never returned a last terrible blow at the whites and from this perilous mission and their thereby avenge the death of his broth- bodies were found on the lake shore er and mother before quitting the soil the following summer. of Iowa."

MURDERS AT LAKE OKOBOJI, MARCH 8, 1857.*

"Oh, bloodiest picture in the book of time; Sarmatia fell, unwept, without a crime."

"On the morning of March 8, just as the Gardner family were about to breakfast, an Indian entered the cabin. He professed friendship and the Gardners shared their breakfast with him. He was soon followed by several more with their squaws and papooses, led by Ink-pa-du-ta himself. The family shared their scanty stores with all these hungry visitors. After they had eaten they began a series of insolent and menacing interferences with the family and their household goods. One demanded ammunition and when Mr. Gardner was taking some from a box to give him, he snatched the box; another attempted to take the powder horn from the wall, but was prevented by Mr. Luce, a son-in-law of Mr. Gardner.


The Indians staid about the house until nearly noon, and finally left. after shooting some of the cattle and driving others before them. They went in the direction of the Mattock *Ex-Gov. C. C. Carpenter, In Midland

Monthly, July, 1895.

the house, shot the cattle and shame- cabin, near which was the cabin of no

About an hour after they had gone, several gun shots were heard by the Gardners in quick succession, and in the direction of the Mattock cabin. This convinced them that the work of of death had begun. Later they discovered several Indians approaching the cabin. The impulse of Mr. Gardner was to barricade the door and sell his life as dearly as possible. But his wife, feeling the hopelessness of any attempt at defense dissuaded him with the argument that if there was any hope for the family, it was in trying to conciliate them. Meanwhile, they reached the house and coming in, asked for flour, and when Mr. Gardner turned to get it, they shot him through the heart. Then one leveled a gun to shoot Mrs. Gardner. Mrs. Luce, her daughter, grabbed the gun and pulled it down, when the Indians seized both mother and daughter and beat them to death with the butts of their guns. Then they snatched the helpless babe of Mrs. Luce from the arms of the girl of thirteen, -now Mrs. Abigail Gardner Sharp,—to whom were clinging with the instinct of terror, not only the babe, but her sixyear-old brother and another little child of Mrs. Luce. Snatching all

The Massacre at the Gardner Home==Abbie Taken Captive.



three of these helpless little ones from six children, a young man, a young the dazed and paralyzed girl, they woman and four younger children. carried them outside the house and wood. They ransacked the cabin, fant child, his brother-in-law Ryan, taking such things as curiosity or and also Mrs. Thatcher and infant their wants prompted, and then led child. As usual they feigned friendaway Abigail, a helpless captive, from ship on entering the house, and as this appalling scene to the Mattock soon as opportunity was afforded they cabin.

bodies of the family were found scat- mothers' arms, they dashed their tered over the ground, the cabin was brains out against a tree at the door. in flames and two of the household After plundering the house, shooting had been left to perish in the fire. several of the cattle and killing the Here there had been an attempt at poultry, they left with their booty, defense, but they had become con- dragging the two helpless and horriscious of their danger too late for or- fied women-Mrs. Noble and ganization. Near the house Dr. Har- Thatcher-into captivity. On riott was lying dead, his gun still be- route to their camp, which was near ing in his hands. Snyder, also dead, the Mattock place, they stopped at was lying in the vicinity, indicating the cabin of the Howes where Mrs. that when the attack was made upon Noble was still more horrified on seethe Mattock family, these two young ing the dead bodies of her mother, men had, undoubtedly, crossed the brothers and sisters. straits to aid in the defense of their friends and had died with their faces to the foe. It was now evening and with savage intuition they celebrated the carnage of the day with an Indian war-dance at this place.

MURDERS AT EAST OKOBOJI, MARCH 9.

The next morning the savages, with appetites sharpened for blood, sallied forth on the war path for the cabins on the east side of East Okoboji. Here were living the families of Howe, his son-in-law, Alvin Noble, and Thatcher with whom was stopping a young man Ryan, another son-in-law of Mr. Howe, and all were entirely ignorant of the fate of their neighbors and of the presence in the neighborhood of Ink-pa-du-ta and his band.

Mr. Howe, having started on an errand to the Gardner cabin, was met and shot a short distance from his he turned his back to set up the tarhome, and his head severed from his get, they shot him through the heart. body. The savages then went to the His wife in horror sprang from the cabin and murdered the remainder of house to run to his relief, but was led

They next visited the Noble cabin, beat them to death with sticks of in which were Noble, his wife and inshot both Noble and Ryan. Seiz-At the Mattock cabin the dead ing the two infant children from their Mrs. the

MARBLE GROVE, SPIRIT LAKE, MARCH 11

On the tenth of March they moved westward across West Okoboji, and the next day northward to Marble Grove at Spirit Lake. Here another opportunity presented itself to slake their thirst in blood. Living alone, far from neighbors, were these two young people, Mr. and Mrs. Marble. Before they were aware of the presence of a human being besides themselves, the Indians were in and around their cabin. As usual they pretended to be friends and made signs of good will. They invited Marble out to shoot at a mark. After a few shots, when his gun was empty, the target fell and they motioned him to set it up. His wife sitting at a window, with a woman's instinct divined their purpose, and, as she suspected, when the family, comprising his wife and to their camp a captive. Before leaving Marble's Grove they again repeated the fiendish orgies of the war dance.

AT SPRINGFIELD, MINNESOTA.

After these events, the Indians moved northwestward with their four captives and booty. On March 26th, they were encamped at Heron Lake, about fifteen miles northwest of Springfield, Minnesota, and thither they started early in the morning of that day.

Their arrival here was, in some measure, anticipated. The day on which they had visited the Howe and Noble cabins, Morris Markham had gone fifteen miles east, to the Des Moines river, for a stray yoke of oxen. Returning to the Gardner cabin late in the evening and finding it a scene of destruction, he believed it to be the work of Indians and started for the Mattock place, where he was diverted from running into the Indian camplocated within the timber and brushby the barking of the Indian dogs. Thence he hastened to the Howe and Noble cabins-the latter his own home—only to find them desolate, or strewn with the mangled remains of former friends. Having traveled thirty miles that day, without food or rest, he remained in the timber until daylight and then hastened to Springfield, eighteen miles north, where, half-frozen and half-starved, he delivered his startling message.

On hearing Markham's story, several families assembled at the home of James B. Thomas, (father of Sylvester P. Thomas, of Havelock,) the largest home in the place and resolved to defend themselves to the end. They also dispatched two young men, Henry Tretts and Mr. Cliffen, to Fort Ridgely for troops. At first there were twenty-two persons, old and young, in the Thomas house, and here most of them remained for seventeen days.

About three o'clock on the afternoon of March 26th, a little eight year old son of Thomas, who had been playing in the yard, rushed to the door, saying, "the boys are coming," refering to the two young men who had gone to Fort Ridgely and who were hourly expected. Quite a number of the people in the house came to the door, several stepping outside, when in an instant there sprang from behind the stable and the neighboring trees a score of Indians, who immediately fired a volley into the group of persons that stood in and around the door. The little boy, William Thomas, who had been deceived by an Indian dressed in a white man's suit, and who had called them to the door. fell mortally wounded in the head. Mr. Thomas was wounded in the wrist, causing the loss of an arm; David Carver was wounded in the left arm and Miss Drusilla Swanger in the shoulder. But in the excitement and rush for the door, none of them realized that they were wounded, and little Willie, who had fallen unnoticed, was left outside, where he soon died of his wound.

Now began a fight for life. There were three men, Jareb Palmer, Bradshaw and Markham, that were not wounded. The two latter seized each a gun, and, knocking the chinking from between the logs to get sight of the enemy, began firing. Palmer, assisted by Mrs. Thomas, barricaded the door, pulling up puncheons or timbers from the floor to strengthen it and protect the inmates from the shower of bullets that came against it. Miss Swanger, though wounded, and Miss Gardner, a sister of Abbie, rendered efficient service during the siege casting by bullets. Mrs. Louisa Church not only assisted by loading guns, but stood at a port-hole and fired at every Indian head she could see. It is believed that she fired the only shot that really killed an Indian.

While this battle was in progress at the Thomas house, a detachment of

PIONEER HISTORYDOF POCAHONTAS COUNTY, IOWA. 34

William and George Woods, the pro- clothing except what they had on, and prietors, and carrying away their leaving the body of little Willie where goods. Others went to the Stewart he fell, sadly and silently started in cabin, where they killed Stewart, his the darkness of the night on a perilous wife and two children, one little boy journey down the valley of the Des of eight years saving himself by flight Moines to Fort Dodge, seventy-five behind a log. and hiding cabins-that of Wheeler, where there course of time, in a forlorn and destiwere two men, Henderson and Smith, tute condition, having tarried two lying with frozen limbs, and that of nights and one day at the cabin of Sheigley, where he and his little son George Granger, the nearest settler on were momentarily expecting an at- the Des Moines, where is now the city tack, were overlooked and left undis- of Estherville, meeting, the Fort turbed.

was vigorously maintained and as vig- ping at the Irish settlement, fifteen orously resisted, till nearly sunset, miles north of the mouth of Cylinder when the Indians ceased firing and creek, on the way. were seen throwing clubs at the horses that were running loose around the ment of troops from Fort Ridgely had stable, to drive them beyond gun- arrived the next day after the battle shot from the house. About dark at the Thomas cabin, having killed little Johnnie Stewart was seen ap- thirty-three persons at the Okoboji proaching the house, creeping on the lakes, one at Spirit Lake and seven at snow amid the timber; and a little Springfield-total, forty-one*-fled imlater Sheigley arrived, wholly uncon- mediately with their four captives, scious of the tragic events that had Abbie Gardner, Mrs. Marble, Mrs. Nobeen transpiring."

FLIGHT FROM SPRINGFIELD.

Having no knowledge of the plans for their relief, and fearing the Indians would fire their dwelling under the cover of night, about nine o'clock it was decided to leave the place. Finding a yoke of oxen left in the stable, they hitched them to the sled and the seventeen persons that were there, three of them having wounds Lake Massacre.

3

Indians attacked the store, killing undressed, taking no baggage and no Two miles distant. They arrived in the Dodge volunteer relief company on The assault on the Thomas house the afternoon of March 30th, and stop-

> The Indians, finding that a detachble and Mrs. Thatcher, to the country west of the James river in Dakota.

> The reason why the foregoing tragic events have always been called "The Spirit Lake Massacre," when Marble alone was killed near that particular lake, is due to the fact that at this early period, this whole lake region was known abroad as that of Spirit Lake.

*Major Williams' report in History of Spirit

IV.

THE RELIEF EXPEDITION TO SPIRIT LAKE.

"Ne cede malis, sed contra audentior ito."-VIRGIL.

"Yield not to misfortunes, but on the other hand, more bravely go forward."

THE FACTS LEARNED.*

three men

A. Wheelock and B. F. Parmenter— They arrived first at the cabin of who, very fortunately, returned to Joel Howe, and here they spent the their homes after locating their night. In the morning they went to claims. About the first of March fol- the Mattock cabin, a mile an a half lowing they started from Newton distant, and found it in ashes and the again for the lakes, and their trials family murdered. These were gloomy during that journey, could they be moments for these men, and, concludnarrated, would scarcely be believed. ing that the entire settlement had Their wagons were drawn by oxen, been wiped out, without tarrying for which, on good roads moved slowly further investigation, they hastened but when wollowing through the to return to Fort Dodge, where they sloughs barely moved at all, and yet arrived on the evening of March 21st, in an emergency of this kind they and delivered their startling message. made as good speed as horses and A public meeting having been called, more than a locomotive that was not nearly every able-bodied man attendprovided with a snow-plow. When ed and it was determined to raise they had arrived within a few miles two companies of volunteers to march of the lakes, on March 15th, their to the scene of the massacre for the oxen became completely exhausted purpose of rescuing any settlers that and they felt constrained to leave might have escaped, and, if possible, them and proceed on foot. They ar- to overtake and punish the Indians. rived at the lakes after the shades of evening had fallen, and the darkness for George, H. Rogers, on Soldier was increased by the gloom of the creek, east of Fort Dodge. On the scenes of death and desolation that evening of March 23d, he went to met their gaze. All congratulations Fort Dodge, and receiving his first inover the completion of a perilous jour- formation of the massacre, learned

MONG the settlers ney were ended. Instead of the who had located in smiles and hearty welcomes, that the Spirit Lake re- they had expected from the settlers gion during the fall with whom they had became acof 1856, there were quainted the previous fall, they were from greeted with the stony glare from the Jasper county—Orlando C. Howe, R. eyes of those who were cold in death.

That winter A. H. Malcolm worked * A. H. Malcolm, Reveille, March 19, 1896. that a rescuing party was to leave in

the morning. Major Williams had or seven miles. organized two companies of men from Fort Dodge and Homer, who had open prairie, one night without fire, is elected as their captains—Company A, well remembered. We were some dis-Charles B. Richards, and Company B, tance east of the present town of John been sent to Webster City, and on a place where there was no timber or this same day, about thirty men had fuel, and we camped on an elevated marched across the prairie from that place to Fort Dodge and organized by the snow. Our feet were wet and we electing J. C. Johnson, captain. A. pulled off our boots, wrung our socks, H. Malcolm became a member of put them on again quickly, lest they Company B. and Guernsey Smith, should freeze, and then to keep warm who also afterward became a resident trotted around the knoll most of the of Pocahontas county, joined this night. When morning came we procompany. The battalion numbered ceeded to McNight's Point, where we about one hundred men and was under built a fire and remained the balance the command of Major William Will- of that day and night. One of the iams.

DIFFICULTIES ENCOUNTERED.

On the morning of March 24th, with loaded teams, the expedition started upon its long, difficult and arduous campaign. As stated before, the winter had been a severe one, but on this particular morning the weather was so mild it began to thaw. The snow was about two feet deep upon ward, following, as nearly as the snow the level and elevated places and would permit, the dragoon trail from often ten feet in the hollows, rendering Fort Dodge to Fort Ridgely. them almost impassable. The means of transportation consisted of three lar to its predecessor until the second wagons drawn by oxen, and three or four horses. It became necessary at the banks of which Emmetsburg is times, in order to get the wagons now located,) when we met the setthrough the snow, to form the com- tlers from Springfield, Minnesota, mand into two lines, separated the dis- whom the Indians had attacked after tance of the wagon wheels apart, and their bloody work at the lakes. They then march and counter-march un- were glad to meet relief and they til they had made a hard beaten track. needed it. They had learned of the Sometimes the snow would not pack approaching and then the entire body of men, tak- themselves in the log house of Mr. ing hold of a strong rope, would draw Thomas and had succeeded in beating the wagons, and through the drifts by main force. these fleeing settlers had started for When all pulled with the strength of Fort Dodge, four days previous, and determination then prevailing, it took were nearly exhausted when met by more than snow to keep something the expedition. The wounded were from moving. Under these circum- cared for, provisions provided and the stances they made slow progress, ad- refugees sent on southward. This ocvancing some days not more than six curred on March 30th.

"The experience of camping on the F. Duncombe. Runners had Bradgate. The night overtoook us at spot, from which the wind had blown men, Geo. W. Brazee, from Chicago, was court-martialed that evening for some fancied misdemeanor. He was a droll sort of a fellow, but, as we found out, nobody's fool. He plead his own case and the incident furnished no small amount of fun for the battalion.

> The next morning we moved on-The experience of each day was very simiday after we left Medium Lake (on Indians, barricaded even the oxen, them off. Under the cover of night,

The impression now prevailed that across the bottoms. This experiment the Indians could be overtaken, and was made. Duncombe, Richards and we pressed onward the following Smith tore up quilts, calked the wagmorning with a renewed determina- on-box and when they had it sufficienttion. Before night Granger's grove ly tight to use as a boat, called for had been reached, and it was there volunteers to cross the creek. All learned that troops from Fort Ridge- were loath to try it the first time, so ly had already scouted the country I (A. H. Malcolm) joined them and we from Springfield to the lakes and that crossed over, "barely escaping shipthe Indians had fied.

miles from the nearest source of of the wind, which had now veered supplies, and had only three day's to the north." We were unable to rerations on hand. It was conced- turn with our rude craft, and as our ed that it was useless to further pur- clothes were wet and freezing we joursue the Indians, and inadvisable for neved on to Shippey's cabin, two and the entire command to go to the lakes a half miles south, where we obtained to bury the dead. Major Williams de- something to eat and spent cided to send on this latter errand night." every fourth man, and that the main body should immediately return.

THE RETURN, CYLINDER CREEK.

"It fell to my lot to return, and the experiences of the march homeward were terrible. The day we passed from Medium lake to Cylinder creek, in Palo Alto county, it rained contin- north side of the creek began to preually so that the creek, which was or- pare for protecting themselves, as best dinarily "a mere thread meandering they could, for the approaching night. through a low bottom," had overflown They took the top off the wagon, its banks, and flooding the bottoms, and, placing the front and hind wheels one-half mile in width to the depth of some distance from three feet, was ten feet deep in the stretched over these a wagon sheet and channel. We arrived at the creek a tent cloth, which they had with about three o'clock in the afternoon, them, and pinned them to the ground having waded through sloughs and on the north, east and west. The marched twelve miles in the rain. As wind was sweeping down from the a matter, of course, there was not a north, the rain had turned to snow, a dry thread in the crowd; and what blinding blizzard raged and the cold should we do, seeing that we could became intense, freezing the wet not cross the creek?

devise some method of surmounting king had unlashed all the furies of his this new and unexpected difficulty. Arctic Empire. Thus, without food, It was first decided to calk a wagon- without fire, without dry clothing, the box, two or three to cross in it, and if men huddled under their improvised possible, stretch a rope over the deep shelter for the night. As the snow channel by the help of which, it was increased, some of the more resolute hoped, the wagon-box might be swung went out and banked the shelter on back and forth over the channel, and the north, east and west. Here they the men and teams reach it by wading

wreck in the passage, owing to the The battalion was now one hundred swiftness of the current and violence the

> "Major Williams*, seeing we could not return, was urged to take the wounded refugees and the best team, and return to Medium Lake, where there were four or five Irish families, and he acquiesced.

The great body of the men on the each other. clothing on the bodies of the men; Various experiments were made to in short, it seemed as if the storm *Ex-Gov. C. C. Carpenter, in Midland.

remained not only through the night, main party arrived two days later, but through the next day and the next after an absence of seventeen days. night, when the storm abated. In the forty-eight hours of its continuance it had bridged the Cylinder, so that the entire command, including teams and horses, crossed on the ice."

combe, Richards, Smith and A. H. ment, having proceeded to the East Malcolm had crossed, as the storm was raging fiercer than ever, they had nine bodies of the dead, marking the fears that the boys on the bank of the resting place of some with piles of creek had frozen during the night. After breakfast they ventured to their ready to return on Saturday, April 4, boat and found the ice on the creek sufficient to carry the weight of a man, except over the channel where the current was swift. Any effort to cross the channel was attended with a great deal of risk. As no one could be seen at the camp, and it was impossible to make themselves heard across the and wearisome journey before them. stream, they were very much con- They met the same impediments, only cerned. Being the lightest in the more difficult to overcome, that the party, it fell to the lot of Malcolm to main command met on its march make the effort to cross over. Taking from Medium Lake to Cylinder Creek. a board found in the wagon box, he They had to wade through sloughs laid it across the channel and care-full of snow and slush, and cross fully crawled over. He found all the streams on which the ice was breaking men alive, but not one of them willing and the water overflowing their banks. to risk the ice, so he re-crossed and In picking their way around sloughs they returned to Shippey's cabin.

was frozen hard, the ice was strong When the mild weather of the mornand the entire command, that had ing turned to a pitiless blizzard, they lain forty hours on the open prairie were still on the prairie between the without food or fire, crossing over, lakes and the Des Moines. The darkproceeded to Shippey's cabin, where ness and the storm were so intense they were fed and otherwise cared for. that they knew it would be impossible Here they remained to follow at their to keep the right course if they proleisure, while Duncombe, Richards, ceeded, so they stopped on the prai-Smith and Malcolm passed on to the rie about eight o'clock in the evening. cabin of Mr. Evans, at McNight's The stronger and more resolute kept Point, where they arrived some time their feet all night and constantly after dinner and received some baked aroused those who were becoming potatoes that were greatly enjoyed. drowsy. When morning came, some Leaving Captain Duncombe at this who had pulled off their water-soaked place, the other three proceeded boots the night before, finding it imhomeward, about nine o'clock in the evening and their blankets and wrap their feet so Fort Dodge the next day; and the they could travel.

THE BURIAL PARTY.

Although the hardships and sufferings of the main command were severe, they were not equal to those of the other party, that went to the On the first morning after Dun- lakes to bury the dead. This detachand West Okobojis, buried twentystone that still remain, and were the morning it began to rain. The majority were in favor of returning that day and started in the early morning, leaving behind R. A. Smith, Messrs. Howe, Wheelock, Parmenter and one or two others.

The party that left found a difficult and looking for crossings over streams, On the second morning the stream they were greatly delayed and wearied. reaching Dakota City possible to get them on, had to cut

SAD FATE OF CAPTAIN J. C. JOHNSON

AND WM. E. BURKHOLDER.

distance and started on their way to- and, after six weeks' marching through ward it, but coming to a slough too snow and slush, oftentimes waist-deep. deep to wade, they differed as to the they arrived at the Big Sioux river. best route around it, and unfortu- While crossing this river on a bridge nately while some went one way, oth- of drift, that consisted of a single log ers took the opposite direction. Mr. a part of the way, an inhuman mon-Laughlin, who first reached the tim- ster, who had previously relieved her ber, gathered some dry leaves from of her burden, thrust Mrs. Thatcher under the trunk of an old tree, loaded into the deep, seething current of the his musket with some paper wadding, river. By a superhuman effort, she fired it into the leaves and started a swam to the bank, and clung to the fire. The others came straggling in, root of a tree, a short distance down one after the other, until all had stream. From this slender refuge she reached the timber but two-Captain was thrust back with clubs and a J. C. Johnson, of Webster City, who little later perished in the swollen commanded the detachment, and current. She was only nineteen years William E. Burkholder, the newly of age. elected treasurer of Webster county, who, going by themselves, were last camped at Skunk Lake, thirty miles seen about five o'clock that day two west of the Big Sioux, two Indians miles distant from their companions, from the Yellow Medicine Agency, in traveling in a southerly direction. Minnesota, came to the camp of Ink-Every effort was made to find them, pa-du-ta, and, with a ransom, secured but without success, and their sad possession of Mrs. Marble, and took fate, as they were special favorites, her with them to be, as it seemed, an threw a gloom over the whole com- adopted daughter to their chief, but a pany. They perished in a slough, few days later she was delivered to west of the Des Moines river, in Palo Hon. Charles E. Flandreau, of Minne-Alto county, where in August, 1868, eleven years later, their remains and the remnants of their guns were in 1885 they resided at Sidell, Napa found.

After the lapse of nineteen days the remainder of the burial party arrived at Fort Dodge, having suffered greatly from exposure and fatigue. Fourteen were so badly frozen that Ink-pa-du-ta and journeyed with him they did not recover for nearly a year, and some were maimed for life.

THE CAPTIVES.

sad story of the captives," will turn seizing Mrs. Noble by the arm with one with interest to the "History of the hand and a stick of wood with the Spirit Lake Massacre," by Mrs. Abbie other, he dragged her from the tent in Gardner Sharp, at present, the only a fit of madness and ruthlessly killed survivor of their number.

When the Indians fled at the approach of the troops from Fort Ridge-

ly, the captives were made to carry They could see the timber in the heavy burdens the same as the squaws,

> Early in May, while they were ensota, for \$1,000. Subsequently she became the wife of S. M. Silbaugh, and county, California.

About four weeks after the departure of Mrs. Marble, Mrs. Noble and Abbie Gardner were purchased by a party of Yanktons, who fell in with further westward. But one night, when she was about to retire, koaring Cloud, son of Ink-pa-du-ta, came to the tepee, or wigwam, where she and Those who would know the whole, Abbie Gardner were together, and, her in front of it:

40 PIONEER HISTORY OF POCAHONTAS COUNTY, IOWA.


A few days later they reached the west bank of the James river, where few days after the death of Mrs. Noble, now is situated the town of Old Ash- three Indians sent by them arrived at ton, in Spink county, South Dakota, the Yankton camp, and by means of a where there was an encampment of ransom gained possession of Abbie one hundred and ninety lodges of Gardner, conveyed her to St. Paul, Yanktons, a powerful branch of the from whence she passed to Dubuque, Sioux nation.

gave full information in regard to the she became the wife of Mr. Cassville captivity of Mrs. Noble and Abbie Sharp. She now resides at her fath-Gardner. Governor Medary, of Min- er's cabin, on the southeast bank of nesota, Hon. Charles E. Flandreau Lake Okoboji. the government agent, and Colonel ly, assisted by the missionaries, Rev. graceful proportions, has been erected Messrs. Riggs and Williamson, now upon the site of the massacre, by the put forth every effort to get some of state of Iowa, at a cost of \$5,000, to the more friendly and intelligent mark this interesting spot. It was Indians to go to the camp and rescue dedicated with appropriate ceremonies them.

On the morning of May 30th, only a then to Fort Dodge and later to her Mrs. Marble and her purchasers friends, at Hampton, Iowa, where

A magnificent monument of gran-Alexander in command at Fort Ridge- ite, fifty-five feet in height and of July 26, 1895.





The spot where Mr. Gardner and his family were buried, is marked by the pile of stones in the foreground, and the place where they lay, by the monument. The Gardner cabin is on the right.

V.

LAST INDIAN TROUBLES IN IOWA.

"But hark! the heavy sound breaks in once more, As if the clouds its echo would repeat: And nearer, clearer, deadlier than before!"



western Minnesota, Dakota and north- that region. ern Nebraska began to cross over into Iowa and commit depredations upon the settlers along the Sioux and Floyd rivers, in Monona and Woodbury counties. Horses were stolen, cattle and killed, gardens and other stock fields were robbed.

- On July 9, 1861, two citizens, Thomas Roberts and Henry Cardua, were killed by the savages, within three miles of Sioux City. They had left the town that morning for the purpose of working a patch of potatoes, three miles distant, and when found the day following, the circumstances indicated they had been fired upon by the Indians in ambush, while returning to their team from a spring in a wooded ravine, where they had eaten their dinner. Both men had families, and the tragedy awakened fear over that portion of the frontier. After this occurrence, the Frontier Guards of Sioux City, a company of citizens of that place, who had organized for the better protection of the counties of distance of twenty feet, and occupy-Northwest Iowa, made an expedition ing it as a military station, it continup the Big Sioux river, nearly 100 ued to be so used until 1865. The miles, and crossing thence to Spirit first troops that occupied it was a de-

OON after the com- Lake, returned down the Little Sioux mencement of our river to Cherokee and Sioux City. civil war, in the Although no punishment was inflicted spring of 1861, ma- upon the Indians, this expedition inrauding bands of In- spired a feeling of greater security dians from south- among the scattered settlements of

LATER TROUBLES IN MINNESOTA.

On August 18, 1862, the Sioux Indians in Minnesota, under Little Crow and other chiefs, attacked the settlers at New Ulm, Mankato and other portions of that state, killing indiscriminately, the unsuspecting men, women and children. Not less than 800 persons were the victims of savage ferocity, and a vast amount of property was destroyed. This sudden and unexpected outbreak depopulated a large portion of Minnesota and spread consternation throughout the northwestern counties of Iowa.

Two small volunteer companies of armed settlers from Spirit Lake and Estherville, going twenty miles north of Jackson, Minnesota, found and buried fifteen bodies. Returning the next day to Estherville, they constructed a high stockade of heavy, sawed timber set on its end in the ground, around the court house at a tachment of the Sioux City cavalry, nied the command in the expedition and the last a detachment of Brack- of that year, and on September 3, 1863, ett's battalion of Minnesota, but participated in the battle of Whitein the meantime it had also been oc- stone Hill, where 136 prisoners were cupied by detachments of the Sixth captured. After this battle they and Seventh Iowa cavalry. During were consolidated with the Seventh this summer (1862) a similar stockade Iowa Cavalry as Company I. On their was erected at Cherokee, and Captain return to Sioux City, Captain Millard, A. J. Millard, of Sioux City, occupied commanding the company, was assignit as headquarters for the detach- ed by General Sully to the command ments located at Sioux City, Spirit of a sub-district, embracing north-Lake, Estherville and that place.

Gen. Henry H. Sibley, ex-governor of with headquarters Minnesota, raising and commanding They continued in the service until a volunteer force, pursued, overtook November 22, 1864, when their term and on September 23d, 1862, won a de- of enlistment expired. cisive victory over Little Crow and his combined force of Indian warriors, at Wood Lake. The defeated chief. accompanied by 300 of his followers and their families, fled westward, to protection of other powerful the bands of their kindred, and left their camp, occupied by more than .2000 souls and 120 white female prisoners, to be captured by Gen. Sibley, two days later. Among the captured were 500 warriors, of whom 300 having been court-martialed and sentenced to be executed, 39 of them suffered the death penalty at Mankato, Minnesota, Friday, December 19, 1862.

LATER INDIAN NORTHWEST.

In May, 1863, Gen. Alfred Sully was assigned to the command of the Department of Dakota, for the better protection of the frontier. His command consisted of six companies of the 6th Iowa cavalry, under the command of Col. David S. Wilson, of Dubuque; Brackett's and Hatchet's battalions, six companies each; and the 2d Minnesota cavalry, a full regiment, making altogether about 2,500 men.

The company of cavalry, known as the 'Frontier Guards,' of Sioux City,* became his body guard, accompa-*Red Men of Iowa, by A. R. Fulton.

western Iowa and eastern Dakota, at Sioux City.

FRONTIER SOLDIERS.

The following residents of Pocahontas county participated in this frontier warfare against the Indians: William Fitzgerald and A. F. Burdick, of Dover township; Chas. Whitney and Hon. James Mercer, of Cedar; Henry Schoentahl, formerly of Colfax; Henry Hayward, of Des Moines, and Col. John B. Kent, of Rolfe.

William Fitzgerald, September 29, 1862. in Allamakee county, enlisted for three years and became a member of Co. F., 6th Iowa Cavalry under Captain Scott Shattuck and Col. David S. Wilson, of Dubuque. He participated TROUBLES IN THE in the engagement at White Stone Hill, September 3, 1863, when they encountered 3000 Indian warriors, and in the engagement that ensued, 300 warriors and 80 soldiers were killed or wounded, and 136 warriors taken captive. In the fall of 1864, he was with a detachment of 1,500 soldiers, that met about 2,500 Indians at Killed Deer, and in a skirmish that lasted all day, many were wounded. He participated also in the battle in the Bad Lands where the Indians made an attack on the troops while on their way to Fort Union, located near the junction of the Yellowstone and Missouri rivers. He was mustered out at Sioux City in October, 1865.

Henry Schoentahl enlisted at Du-

44 PIONEER HISTORY OF POCAHONTAS COUNTY, IOWA.

buque October 16, 1862, for three years 16, 1863, with an equipment consisting as a member of Co. M., 6th Iowa Cav- of one wagon, drawn by six mules, for alry under Captain V. J. Williams each company, and several additional and continued in the service until ones loaded with supplies. They were Oct. 15, 1865, when he was mustered to join the command of Gen. Sully at out at Sioux City, having served three Fort Randall, D. T., make an expediyears, lacking only one day, and par- tion against the hostile Indians and ticipated in the battles with the In- subjugate them. dians at White Stone Hill, Hart Mound and the Black Hills.

Fitzgerald and Schoenthal joined at Council Bluffs and Sioux City, where the time of its organization, was re- they arrived April 25th. Here they cruited about the first of October, crossed the Missouri river and arrived Co. A. from Scott and Clinton coun- at Yankton on May 20th, opposite ties; Co. B. and Co. M., Dubuque Fort Randall two days later, and at county; Co. C., Fayette; Co. D., Win- Fort Pierre June 4th, where they neshiek; Co. E., Pottawattamie; Com- found a detachment of the 7th Iowa panies F., I. and K., Johnson and con- Cavalry on guard. tiguous counties; Co. G., Delaware; Co. H., Linn; Co. L., Clayton county. Indians under the command of Little The regiment went into camp at Crow and Big Head, September 3, Camp Hendershott, Harrison street, 1863, where the White Stone Hill bat-Davenport, about the last days of No- tle was fought, was made by the Third vember, 1862, and was mustered into Battalion of this regiment, consisting the United States service January 31 of companies C., F., I. and M., under and February 3, 1863.

mand until June, 1864, when he re- surrounded by hills that were covered signed and Lieut. Col. Samuel M. Pol- with white stones. On reaching the lock, of Dubuque, was promoted. summit of one of the surrounding Rev. David N. Mitchell, of Cedar Rap- hills, this band of 300 men suddenly ids, was chaplain.

There was a romantic idea* existing among a number of the men, that the great majority of the Indians were the real nobility of the country; that the few who had been committing the diabolical outrages at Spirit Lake, New Ulm and other places, were the offscourings of that noble race. But the them in the distance, near sunset, first sight of a camp of friendly Indians-at the Yankton Agency on the down the wigwams and load the po-Missouri mance and every subsequent acquaint- with a strap over the back. The parance with 'the noble red' went to em- pooses were put in baskets and strapphasize the idea that "the good In- ped on the poles that extended from dian was the dead one."

Indians in Dakota."

On the route through Iowa they passed Iowa City, Marengo, Des The 6th Iowa Cavalry, which Messrs. Moines, Grove City Cass county,

The discovery of the campof Sioux command of Major A. E. House. The Colonel David S. Wilson was in com- savages were camped on a little lake discovered, that in front of them and only a short distance away, were hundreds of tepees and about 3,000 Indians. They deemed it unwise to precipitate an attack until the arrival of Gen. Sully with his command, twelve miles distant.

When Gen. Sully was discovered by the squaws and old men began to take river—dispelled that ro- nies with tent poles, one on each side, the ponies to the ground. The wolf The regiment left Davenport March dogs were loaded the same as the *J. H. Tripp in "Three Years Among the ponies, only the loads were lighter. The young warriors, who on the arriv

al of the battalion, with a wild yell Hill.) This camp was protected on never to be forgotten, rushed to the each side by a rocky bluff, and a short lake and taking some blue clay marked distance above it was a large spring of themselves hideously for the fray, water which, flowing out of a sandnow, fully aware of their danger, un- rock, formed a large basin and thence dertook to retreat toward the James flowed in a strong stream through the river. The battalion moved to the center of the Indian camp. east of them to hold them in check. approach of the Minnesota troops to Then they raised their war-song and which Whitney belonged, the Indians when it ceased, one of the chiefs fired deserted their camp. Their tepees, the first shot, and it struck Caspar or wigwams, were made of tamarack Wagner, one of the best young men of poles covered with dried buffalo hides. Co. F., in the forehead, killing him Most beautiful robes were found here instantly. Wm. stood next to him in the ranks, re- able things, but no soldier was perceived at the same time a severe mitted to take anything away with wound in the side.

Indians rushed forth from the rayine burned, and when after two days they shouting, "Get away! get away!" and departed, every wagon was searched throwing their buffalo robes over their and all contraband goods found conheads, stampeded the horses of the cealed, were destroyed. Thence they battalion. By this means, and under moved northwest to Fort Berthold, the cover of night, many of the war- on the north bank of the Missouri, riors made their escape, leaving the within thirty miles of British Amerold men, the squaws, pappooses and ica, and later westward to Fort Union, dogs, all of whom, including fifty at the junction of the Yellowstone warriors, were captured and taken to and Missouri rivers. Fort Sully.

Indians, since they had made this souri, and began the erection of a fort camp to catch and cure their winter's and winter quarters, afterwards known meat, and the season being pretty as Fort Wardworth, where there well advanced they had a large quan- seemed to be no materials at hand tity on hand, all of which was de- suited to their needs. They began by stroyed.

time in Moore county, Minnesota, square that was about thirty rods in at Fort Snelling, near the Falls of St. length on each side, and when that Anthony, enlisted December 28, 1862, was completed the men built sod in Co. B., 2d Minnesota. He passed shanties for themselves, covering first to Fort Ripley, Minnesota, where them over with brush and earth. In they spent the first winter, and thence these sod shanties six companies of in the spring of 1863 to Fort Rice, the 2d Minnesota regiment spent the where, under the command of Gen. winter of 1863 and 1864. In these Sully, they tarried until the arrival of rude winter quarters, Charles Whitthe 6th Iowa cavalry. Then they new experienced the severest blizzard crossed the Missouri river and went of his life; one that prevented the through the nameless regions beyond, soldiers from going out of their shanuntil they arrived at the large Indian ties for food during its continuance,

On the Fitzgerald, who and many-other desirable and valuhim. Explicit orders were given that At a signal given by their chief, the everything must be destroyed or

From Fort Union they returned to This defeat was severely felt by the Crow creek, a tributary of the Misdigging a three-foot trench and throw-Charles Whitney, residing at that ing up an embankment around a camp in the Bad Lands, (White Stone and caused the loss of seventeen

mules and thirty horses belonging to Lake region, in July and August. the command at the Fort.

Moines township, now a resident of county, became a member of Co. M., Rolfe, in September, 1864, became a 6th Iowa cavalry, and spent the enmember of Co. G., 6th Iowa cavalry, suing winter at Fort Randall, Dakota under Captain A. B. Moreland, and territory, and accompanied the comspent the ensuing winter at Fort mand under Gen. Sully in the expedi-Berthold, within thirty miles of Brit- tion to the Devil's Lake region, during ish - America. company returned to Fort Rice where, together with four companies of the First and three companies of the Fourth U.S. V. infantry, it was left to guard the Fort during the months of July and August, while the command under Gen. Sully was at Devil's Lake.

On July 28, (1865) the Indians in that vicinity undertook to destroy the Fort and plunder the premises. Their plan of battle covered a field two miles in extent, from right to 1881 to 1884, under Gen. John Gibbon, left, and the attack was made simultaneously at all points, indicating preconcerted action, and preventing the troops in one part from knowing what was transpiring in another. The operations on the field were directed by Lieut. Col. Pattee, of the 7th cavalry. Company G., of the 6th Iowa cavalry, occupied the left wing, and twelve Indians were found dead in that part of the field. The Indians were repulsed with fatal effect at all points of the line, and it was said "There is many a squaw that will bewail the brave killed on the 28th of July, 1865." killed and wounded. After one year's service on the frontier, Henry Hay- merited death while making a raid ward was mustered out with the 6th with a small party in 1863, and his Iowa cavalry, October 17, 1865, at successor, Sitting Bull, the Bad, (Ta-Sioux City.

on October 11, 1864, became a member of the Indians of this country, taking of Co. K., 6th Iowa cavalry, under rank with Te-cum-seh and Black Captain John Logan, and spent the Hawk. ensuing winter at Fort Sully, Dakota territory, and accompanied the com- ted Tail accepted terms of peace,

Hon. James Mercer, of Cedar town-Henry Hayward, formerly of Des ship, on October 28, 1864, in Dubuque In June, 1865, "this the summer of 1865. Later, he spent some time at Fort Berthold and Yankton, and on October 17th, following, at Sioux City, was mustered out with his regiment, having spent one year in the service.

> Col. John B. Kent, of Rolfe, in 1879, in Minnesota, enlisted in the regular army of the United States for service on the frontier, and spent the first two years in the military school at St. Paul. As a member of the 7th U. S. infantry, he served three years, and participated in several expeditions in the northwest, traversing the states of Minnesota and Wisconsin and the territories of Colorado and Wyoming. At the time of his discharge, March 10, 1884, at Fort Laramie, Wyoming, he held the rank of First Sergeant.

On February 1, 1894, by Gov. Frank D. Jackson, he was appointed an aidde-camp to the commander-in-chief of the Iowa National Guard, with the rank of Lieut. Colonel.

SITTING BULL.

Little Crow, (Tah-o-ah-ta-du-ta) the A large number were Sioux chief who directed the Minnesota Massacre of 1862, met his richly tun-ka E-yo-tun-ka) became one of A. F. Burdick, of Dover township, the most famous of the warrior chiefs

In 1864, when Red Cloud and Spotmand under Gen. Sully, to the Devil's Sitting Bull refused to meet the on the steamboats and commerce of Indian village or encampment of 2,000 the upper Missouri, massacred several lodges, and immediately attacked it. boatloads of returning miners and With five companies he made a charge captured large quantities of gold-dust into the camp, and in a very short that he traded with the northern time every man was killed. Nothing half-breeds for arms and ammunition. is known of the operations of this

Valley, in Montana, and in 1868 at- dicated by their dead bodies. The Intacked the settlement of Muscleshell, dians received them with a murderbut suffered defeat and the loss of ous fire from all directions, while the thirty-six warriors. In 1869 and 1870, greater portion of them fought on he devoted his attention to the horseback. Custer, his two brothers, slaughter of the Crows, Shoshones a nephew and brother-in-law were all and other tribes that were friendly killed, and not one of his detachment to the whites. In 1872, one of his of 200 escaped. Major Reno, who bands made a raid through the Galla- commanded the other seven compatin Valley, massacreing a number of nies of his army, attacked another farmers and capturing 500 horses. portion of the camp and when the In-In 1873, he made a night attack on dians retreated, the battle-field which Col. Baker, and the year following was a narrow ravine, looked like a drove the Crows from their agency slaughter pen. Three hundred and and reservation. In 1875, he captured fifteen of the troops had fallen, and a government wagon train on the Carroll road, and killed a number of recruits who were on their way to the Montana military posts.

He defied the government and indulged the hope he could get the entire Sioux nation to join him and he would then drive the whites back into the sea, out of which they came.

GEN. CUSTER'S SAD FATE.

pedition against him was literally an- reduced in numbers, surrendered to nihilated. Gen. Custer marched up the military authorities of the United the Rosebud and thence to the Little States.

peace commissioners and, making war Big Horn river, where there was an In 1867 he threatened the Gallatin battalion except that which was infully twice the number of Indians.

No opportunity presented itself for chastising the Indians until in May, 1877, when Gen. Miles met a force under Sitting Bull, routed them and killed fourteen of their number. After this battle, Sitting Bull and his warriors crossed to the British possessions where they remained until the summer of 1881, when he and his On June 25, 1876, Gen. Custer's ex- followers, disheartened and greatly

VI.

SPANISH GRANTS AND JOWA INDIAN TREATIES.

"The better part of valor is-discretion."

THE LOUISIANA PROVINCE.



ica, was signed at Paris, February 10, ana until Oct. 1, 1800, when it was 1763. By this treaty France relin- ceded back to France. In 1803 it was quished her claim to the territory east sold to the United States by Napoleon of the Mississippi, and that river be- for 60,000,000 francs, to prevent it came the western boundary of the from falling into the hands of Great British Colonial possessions. When Britain. this treaty had been signed, England assigned the valley of the Ohio and the adjacent region as Indian domain, and by proclamation dated October 7, 1763, prohibited the intrusion of white settlers upon these lands. This measure, however, came too late, for a few settlements had already been made Chien, the chiefs of the Fox tribe of and the tide of emigration was mov- Indians, who had a village on the west ing rapidly to that part of the front- side of the Mississippi, near where the ier.

Iowa prior to 1763 was claimed by to Dubuque, who was called by them France by virtue of the right of dis- "Little Knight," a tract described in covery, but in that year, with a vast the conveyance as "147,176 acres of extent of other territory known as the land situated at a place called the Province of Louisiana, and which in- Spanish Mines on the river Mississippi cluded all the country from the Gulf at a distance of 440 miles from St. of Mexico on the south to the British Louis, forming in superficies about possessions on the north and from the twenty-one leagues, beginning at the Mississippi river on the east to the heights of the little Maquoketa to Sabine river and range of the Rocky the heights of the Mesquatic Manque, Mountains on the west, was ceded to being in front of said river seven

HE treaty of peace Spain, and in that year French power between France and disappeared from North America. England at the close Added to her other North American of the Seven Years' Colonies, this Province gave to Spain war, which was iden- control of more than half the contitical in time with nent at that time. Spain held the the French and Indian war in Amer- Sovereignty of the Province of Louisi-

> During the thirty-seven years that Spain held possession of it, several grants of land within the limits of the present state of Iowa were made.

DUBUQUE'S TREATY.

September 22, 1788, at Prairie du city of Dubuque is now located, sign-The territory within the limits of ed an article by which they conveyed

leagues, by depth three leagues; the States. In consideration of this occuwhole forming the said tract of the pancy, the United States, July 3, 1814, the Spanish Mines."

This was the first conveyance of any title to Iowa soil by the Indians to the whites, and here Julien Dubuque became the founder of the white man's first settlement in Iowa. The conveyance, however, comprehended only the right to occupy and work the mines within the limits specified.

boring Indian tribes with great favor, and especially by the Sacs and Foxes, he having taken as a wife a maiden of the latter tribe, named Po-to-a.

DUBUQUE GRANT.

Julien Dubuque, having in 1788 obtained from the Fox tribe of Indians, four Indian chiefs and head men who permission to work the lead mines were, as Black Hawk affirmed, withwhere the present city that bears his out authority to act for their nation, name is situated, found his claim so entered into a treaty with the United valuable that he began to desire a States, by which they sold all the more complete title. Therefore, in claim of the united nations of the 1796, he filed a petition with Coronde- Sacs and Foxes to the immense tract let, the Spanish Governor of Louisiana of country lying between the Missisand received a grant of a tract that sippi, Illinois, Fox river of Illinois embraced more than 20,000 acres on and Wisconsin, rivers, comprising which the lead mines were located, about 50,000,000 acres. The considerand which he continued to work until ation given was the protection of the his death in 1810, when they reverted United States and goods delivered to again to the Indians. The latter con- the value of \$2,234.50 and an annuity tinued to hold possession of the coun- of \$1,000 (\$600 to the Sacs and \$400 to try in this part of Iowa until 1832, the Foxes) forever. An article in when the "Black Hawk Purchase," this treaty provided that as long as which included the "Dubuque Claim" the United States remained the ownwith their "Mines of Spain," was er of the land, "the Indians belonging made by the United States govern- to the said tribes shall enjoy the privment.

GIRARD GRANT.

In 1795, the lieutenant-governor of Louisiana granted to Basil Girard, a tract-of 5,760 acres situated within the limits of the present county of Clavton. Girard was a French trader, and had been the companion of Dubuque at Prairie du Chien. He continued to occupy the land so granted during the time the country passed from Spain, and later from France to the United

issued a patent for the land to Girard in his own right. His heirs subsequently sold the entire tract for \$300. The present city of McGregor is situated on the "Girard Tract."

THE HONORI GRANT.

On March 20th, 1799, the lieutenantgovernor of Upper Louisiana granted Louis Honori-Tesson a tract of land one Dubuque was regarded by the neigh- league square where the present town of Montrose, in Lee county, is situated. On this claim apple trees had been planted by a half-breed Indian named Red Bird, as early as 1798.

ST. LOUIS TREATY.

On November, 3, 1804, at St. Louis, ilege of living and hunting" on said land.

This treaty it was alleged, was violated by those tribes who, in the war of 1814, took sides with the British, and on May 13, 1816, it was renewed and re-enacted with the chiefs and warriors of the Sacs of Rock river and the adjacent country.

IOWA INDIAN TREATIES. *

With the Sioux, 1815.-This 1. *Red Men of Iowa, 412.

PIONEER HISTORY OF POCAHONTAS COUNTY, IOWA. 50

July 19, 1815, by William Clark and of the Sac and Fox tribes. By this Ninian Edwards, commissioners, with treaty the latter for a valuable conthe chiefs and head men of the Sioux sideration sold all their title to lands Indians, occupying northern Iowa and in Missouri, which consisted of the Minnesota, was ratified December 26, northern portion of the state, extendfollowing. It was made at the close ing from the Mississippi to its westof the war of 1812, and was merely a ern boundary. By this treaty, 119,000 treaty of peace and friendship on the acres were reserved in southeastern part of these Indians toward the Iowa, for the use of the half-breeds of United States.

was made September 12, 1815, at Port- tract occupied the strip of country beage, by Messrs. Clark, Edwards and tween the Mississippi and Des Moines Auguste Choteau, commissioners, and rivers, south of a line drawn from a the chiefs and head men of the Sac point on the Des Moines river, about tribe. This was a treaty of peace one mile below Farmington, east to the and friendship, and included a re- Mississippi river, at the lower end of affirmation of the general treaty made Fort Madison; including Keokuk and at St. Louis in 1804.

3. commissioners, at Portage, September tion was suggested and urged in the 14, 1815, concluded a separate treaty council by a half-breed orator of the with the chiefs and head men of the Fox tribe, named Morgan. Fox tribe, of similar import to the one made with the Sac tribe. In this treaty the Foxes agreed to deliver all prisoners held by them, to the officer in command at Fort Clark,-now Peoria, Illinois.

4. With the Iowas, 1815.—The same commissioners at the same place, on September 16, 1815, concluded a treaty of peace and good-will with the Iowa tribe of Indians, that was ratified December 26, following.

With the Sacs of Rock River, 5. 1816.—This treaty was concluded by the same commissioners at St. Louis, May 13, 1816, and was ratified December 30th, following. In it the St. Louis treaty of November 3, 1804, was re-affirmed by twenty-two chiefs and head men of the Sacs of Rock River. Black Hawk attached to it his signature, or, as he said, "touched the goose-quill."

This treaty was concluded at Wash- rect line to the second or upper fork ington city, August 4, 1824, by Will- of the Des Moines river; thence in a iam Clark, commissioner, and ten reg- direct line to the lower fork of the

treaty, made at Portage, Minnesota, ularly delegated chiefs and head men the Sac and Fox nation, and was 2. With the Sacs, 1815.—This treaty called the "Half Breed Tract." This all the land between said line and the With the Foxes, 1815.—The same junction of the rivers. This reserva-This treaty was ratified January 18, 1825.

7. With Various Tribes, 1825.—On August 19, 1825, a treaty was concluded at Prairie du Chien, by William Clark and Lewis Cass, commissioners on the part of the United States, and representatives from the Chippewas, Sacs and Foxes, Menemonies, Winnebagoes and a portion of the Ottawas and Pottawattamies. The principal object of this treaty was to make and preserve peace between certain contending tribes as to the limits of their respective hunting-grounds in Iowa. It was agreed that the United States should run a boundary line between the Sioux on the north, and the Sacs and Foxes on the south, as follows: Commencing at the mouth of the Upper Iowa river, on the west bank of the Mississippi and ascending said Iowa river to its west fork; thence up the fork to its source; thence crossing 6. With the Sacs and Foxes, 1824.- the fork of Red Cedar river in a diCalumet (Big Sioux) river, and down held, that portion of Iowa known as

8. Sioux.-On July 12, 1830, the Sacs and ed States was also to give the Winne-Foxes in a council at Prairie du Chien, bagoes, beginning in September, 1833, ceded to the United States a strip of and continuing for twenty-seven succountry twenty miles in width, lying cessive years, \$10,000 in specie, estabsouth of the line established in the lish a school among them with a farm treaty of August 19, 1825, and extend- and garden and to provide other faing along on the south side of said cilities for the education of their line from the Mississippi to the Des children, not to exceed in cost \$3,000 a Moines. Sioux, whose possessions were north of this line, also ceded to the United —By this treaty, concluded Septem-States a similar strip twenty miles ber 21,1832, the United States came wide, extending along the north side into possession of that portion of Iowa of said line from the Mississippi to known as the "Black Hawk Purchase." the Des Moines. At the ratification The commissioners on the part of the of this treaty, February 24, 1831, the United States were General Scott and United States came into possession of Governor Reynolds, and the council a portion of Iowa, forty miles in was held on the west bank of the Miswidth, extending along the Clark sissippi, where Davenport is now sitand Cass line of 1825, from the Miss- uated. Keokuk, Powesheik, Pashepaissippi to the Des Moines. the tract that was known as the head men of the Sac and Fox tribes, "Neutral Ground," and the tribes on were in the council, the treaty was either side of the line were allowed ratified February 13, 1833, and took to fish and hunt on it unmolested, effect June 1st, following. until it was made a Winnebago reservation, and the Winnebagoes moved first by which the Indians relinquished to it.

9. At the same time and place the treaty up any portion of Iowa for settlement was made respecting the "Neutral by the whites. The limits of the ter-Ground," July 15, 1830, the Sacs and ritory ceded in this treaty are thus Foxes and other tribes ceded to the described: "Beginning on the Missis-United States a portion of the west-sippi river at a point where the Sac ern slope of Iowa, the description of and Fox northern boundary line, as which appears on the 26th page of established by the second article of this volume.

10. This treaty was concluded at Fort boundary line to a point fifty miles Armstrong, on Rock Island, Septem- from the Mississippi, measured on ber 15, 1832, by General Winfield Scott said line; thence in a right line to the and Governor John keynolds, of Illi- nearest point on the Red Cedar, of nois. The Winnebagoes ceded to the Iowa, forty miles from the Mississippi; United States all their lands on the thence in a right line to a point in east side of the Mississippi, and in the northern boundary of the state of part consideration therefor, the Unit- Missouri, fifty miles from the Missised States granted to the Winnebagoes, sippi river; thence by the last mento be held as other Indian lands were tioned boundary to the Mississippi

that to its junction with the Missouri. the "Neutral Ground," the exchange With the Sacs and Foxes and to take place June 1, 1833. The Unit-In the same treaty the year, for twenty-seven successive years.

> 11. With the Sacs and Foxes, 1832. This was ho and some thirty other chiefs and

Although this treaty was not the to the United States their title to lands With Various Tribes in 1830.— in Iowa, it was the first that opened the treaty of Prairie du Chien, July, With the Winnebagoes, 1832.- 1830, strikes the river; thence up said

river, and by the western shore of said treaty of August 19, 1825, and between river to the place of beginning."

of 400 square miles on Iowa river was same \$160,000. made for the Sacs and Foxes, including Keokuk's village on its right bank, This treaty was concluded at the Sac and it was known as "Keokuk's Re- and Fox Agency (now Agency City) serve." Under this treaty, and in October 11, 1842, John Chambers, govconsideration of the lands ceded, the ernor of the territory of Iowa, acting United States agreed to pay the Sacs as commissioner, and it was ratified and Foxes annually, for thirty consec- March 23, 1843. In this treaty the utive years, the sum of \$20,000 in spe- Sacs and Foxes ceded all of their lands cie, and to pay the debts of the Indians west of the Mississippi, to which they at Rock Island, amounting to \$40,000, had any claim or title, and were to be the accumulations of seventeen years. removed from the state at the expira-

12.This was the treaty by which the Sacs 1842. A part of them were removed and Foxes ceded to the United States to Kansas in the fall of 1845 and the "Keokuk's Reserve," being 400 square rest in the spring of 1846. The site of miles on Iowa river. In consideration the city of Des Moines was included of this relinquishment, the govern- in this treaty. ment stipulated to pay \$30,000 and an annuity of \$10,000 for ten consecutive years, together with some indebtedness of the Indians. This treaty was negotiated by General Henry Dodge, as commissioner, at a council held on the site of the present city of Davenport.

With the Sacs and Foxes, 1837. 13. -This treaty was made at the city of Washington, October 21, 1837, and by Carey A. Harris, commissioner. By reference to the map it will be seen that the western boundary of the Black Hawk Purchase of 1832 was very far from a straight line, and in 1837 it was proposed to make it a straight line. By this treaty the Sacs and Foxes ceded to the United States a tract of country west and adjoining the Black Hawk Purchase, containing given two years later. 1,250,000 acres. This treaty was ratified February 21, 1838, and the lands were usually called by the early settlers the "Second Purchase."

and Foxes relinquished to the United in his own right. He believed in the States all their right and interest in Great Spirit. He worshipped no idols the country lying south of the bound- nor bowed to any superior but the ary line between the Sac and Fox great "Manitou." He made no sactribes and Sioux, as described in the rifice of human life to appease the

the Mississippi and Missouri rivers, Out of this purchase a reservation the United States paying for the

14. With Sacs and Foxes, 1842.-With the Sac and Foxes, 1836.— tion of three years from October 11,

> With the Sioux, 1851.—In 1851, 15. a treaty was made with the Sioux, by which they relinquished to the United States their title to all lands within the limits of the state of Iowa, that were not included in previous treaties. Under this treaty were comprised all the lands north of the Neutral Ground, east of the Des Moines river, and west of it all lands not included in the Western Slope treaty of July 15, 1830. That part of Webster county, that is west of the Des Moines river, Pocahontas and other counties of northwest Iowa continued to belong to the Sioux Indians until this treaty of July 23, 1851, when the last Indian title to lands in Iowa was extinguished and possession

"The warrior lover woos no more His dusky, dark-eyed forest maid, Nor wins her heart by counting o'er The braves beneath his war-club laid."

The Indian, who possessed the soil At the same time and place the Sacs at the dawn of civilization, was here

wrath of an offended Deity. He be- ground. He never blasphemed. the elysian fields of the good hunting- earlier life.

lieved in a future of rewards but not His home is where the finger of desof punishments, and was ever ready tiny points; yet his sympathies often and proud to sing the death-song even clustered deeply around the place of at the stake, that he might enter his nativity and the scenes of his



VII.

THE TRANSITIONS FROM DISCOVERY TO STATEHOOD.

"Arms and the man I sing, Who, first from the shores of Troy sailing, Driven by fate, came to Italy and the Lavinian Country; Much was he tossed over land and sea, by the powers supernal, While he builded his city."—VIRGIL.

FERNANDO DE SOTO.



nando De Soto, a Spanish captain, the Indians had called the "Father of who had assisted Pizarro in the Con- Waters." They and their companquest of Peru, and later had been ap- ions, who consisted of five assistant pointed by the king of Spain, governor boatmen, floated down the river withof Cuba and president of Florida. out exploring the country or seeing This daring explorer, intent on find- any of its inhabitants, until the 25th ing gold, in 1539, landing on the west of June, when they landed at a place coast of Florida with 600 followers, near the mouth of the Des Moines made his way through pathless for- river, now Lee county. Here, going ests and almost impassable swamps to ashore, they were probably the first the Mississippi river, which he dis- white men to set foot on the "Beauticovered early in 1541. Crossing it he ful Land," and, finding fresh traces passed many miles up the Washita of men on the sand and a path that river and there spent the ensuing led to a prairie, these two heroic piowinter. On his return to the Missis- neers followed the latter until they sippi, in May or June, he died and his discovered an Indian village on the body was sunk in its waters.

MARQUETTE AND JOLIET.

French Jesuit Missionary, and Louis mouth of the Arkansas river, where Joliet, a fur trader of Quebec, started they were warned not to go farther. from the settlements in Canada, to they returned, paddling their canoes find a great river that the Indians against the powerful current of the told them lay west of Lake Michigan. river, feeling well repaid for their Making their way in birch-bark ca- voyage of discovery.

HE early history of noes to the head of Green Bay, they the Province of Lou-paddled up the Fox river to a place isiana, of which Iowa they called Portage-now Portage formed a part near City-then carrying their canoes the center, is one of across, a distance of two miles, they the most interesting embarked on the Wisconsin river, and chapters in the annals of our country. on the 17th of June, 1673, re-discovered It was first visited in 1541, by Fer- the Mississippi, the mighty stream bank of the river and two other Indian villages on a neighboring hill. In May, 1673, James Marquette, a After proceeding southward to the

THE TRANSITIONS FROM DISCOVERY TO STATEHOOD. 55

LA SALLE.

voyager and discoverer La Salle, a Upper and Lower Louisiana; and the man of active brain and iron will, set occupancy of St. Louis by the United out from Montreal to complete the States as a military station, was imwork of Marquette and Joliet. To mediately followed by the important carry the supplies for his expedition, treaty of 1804, in which the Indians he built on the shores of Lake Erie, relinquished their title to the lands not far above Niagara, the first sail- east of the Mississippi river. ing vessel ever launched on the great year nearly all of what is now the lakes. In the fall of 1681, landing at state of Louisiana was erected into a the foot of Lake Michigan, where territory under the name of Orleans, Chicago now stands, he crossed over to and in 1810 this territory was inthe Illinois, and going down that riv- creased with an addition east of the er, entered the Mississippi in Febru- Mississippi, and in 1812 it was adary, 1682. On the 19th of April fol- mitted as a state under its present lowing, he had reached the sunny name (Louisiana), and with its preswaters of the Gulf of Mexico. There ent boundaries. he set up a rude wooden cross on which he fastened a metal plate, bear that Upper Louisiana-that part of ing the arms of France. Then with the province volleys of musketry and loud shouts of parallel, consisting now of Arkansas, "God save the King!" he took posses- Missouri, Iowa and southern Minnesion of the entire vast territory water- sota-should be organized into a court ed by the Mississippi and its tribu- district and attached it to the territaries. To this region of unknown ex- tory of Indiana for governmental and tent at that time, twice as large as judicial purposes." France, Spain and Germany united, ment gave rise to the term "District he gave the name of Louisiana, in of Louisiana," that occurs in the honor of Louis XIV, the king of early history of this part of the coun-France.

was held by France until 1763, when ains. it was ceded to Spain. In 1800 it was ceded back to France, and in 1803 pur- attached to the territory of Illinois chased by the United States, and yet for judicial purposes. its western boundary was not definitely determined until the treaty of 1819 with Spain, when Florida was included and also ceded to the United States.

ince was a great event in American Two years of bitter controversy over history. It was referred to as "an her request to be received as a slave event so portentous as to defy meas- state, followed in congress, that urement; it gave a new face to poli- threatened the dissolution of the tics and ranked in historical import- Union. This controversy was settled ance next to the Declaration of Inde- by the adoption of the famous "Mispendence." As soon as it came into souri Compromise," that forbade slavthe possession of the United States it ery in all that portion of the Louisi-

was formed into one territory, that Six years later (1679), the French a few months later was divided into That

"March 20, 1804, congress provided north of the -33d This arrangetry, and extended from the Mississippi As stated above, this vast province river to the range of the Rocky Mount-

In 1807, for a brief period, Iowa was

TERRITORY OF MISSOURI.

The first division of Upper Louisiana, to which Iowa belonged, was in June, 1812, when the territory of Missouri, including Iowa was organized. THE LOUISIANA PROVINCE DIVIDED. In 1818, Missouri, applied for admis-The purchase of the Louisiana Prov- sion to the Union as a slave _state.

allel of 36 degrees, 30' north latitude- Julien Dubuque secured from the Inthe northern boundary line of Arkan- dians the grant of land containing sas—except in Missouri.

came a state, Iowa was detached and, March 24, 1810, when his lease exwith other territory, remained, with- pired. out a government either political or judicial, until June 28, 1834,-one year Girard Tract, in Clayton county, and after it was opened for settlement, - occupied it with others under the when, because of unpunished outlawry Spanish, French and American govand crime, it was included in the ter- ernments. He was finally granted a ritory of Michigan.

MICHIGAN, WISCONSIN, IOWA.

By an act of congress, June 28, 1834, all the country north of Missouri, that was included in the Upper Province of Louisiana "for the purpose of temporary government, was attached to and made a part of the territory of Michigan," and so continued until the admission of that territory into the Union as a state, June 15, 1836.

July 4, 1836, Iowa became a part of the newly organized territory of Wisconsin, that included the present states of Wisconsin, Iowa, Minnesota and the eastern part of North and South Dakota.

July 12, 1838, the territory of Iowa, including Minnesota and the eastern part of North and South Dakota, was organized.

December 28, 1846 after eight years of territorial government, Iowa was admitted into the Union as a sovereign state, in succession the twentyninth.

EARLY SETTLEMENTS.

For 113 years after the discovery of Iowa by Marquette and Joliet, it remained virtually an unknown land. In that period of slow transportation men, Sergeant Floyd, died and was and limited reading, but of numerous buried on a bluff that has since been discoveries of new lands, the discovery known as Floyd's bluff, and the little of this interior portion of the North river in that section has been called American continent, failed to attract Floyd river. public attention. No effort was made to effect any settlement within the 1807, Robert Fulton made his sucborders of what is now the state of cessful trial trip on the Hudson with

ana Purchase lying north of the par- Iowa, until the fall of 1788, when the lead mines, along the Mississippi, When, on July 19, 1820, Missouri be- which he occupied until his death,

> In 1795, Basil Girard located on the patent in his own right, by the land office of the United States.

> In March, 1799, Louis Honori established a settlement upon the site of the town of Montrose, in Lee county, which he improved and occupied until 1803. Two years later this property passed to Thomas F. Roddick, and to his heirs the original title to one section of land was confirmed, making this the first and oldest legal title to lands in Iowa.

> Various venturesome parties of hunters, trappers and Indian traders made temporary settlements along the Mississippi, within the limits of Iowa, from 1820 to 1830, but did not permanently remain. In 1809 a military post was established at Fort Madison, but inasmuch as it was in violation of a treaty stipulation, it was soon abandoned.

> The western border of Iowa was traced in 1805, by Captains Lewis and Clark. They held an important council with the Indians, on the Missouri river bluffs in the northwest corner of what is now Pottawattamie county, and named the place "Council Bluffs." As they journeyed northward on the east bank of the Missouri, one of their

> St. Louis was founded in 1764. In

the "Clermont," and steam, as a motive power on American rivers, was until the winter of 1831, when the demonstrated to be a practical force United States Government ordered the and soon had large application. In miners to desist and remove from the 1817, the first steamboat reached St. territory west of the Mississippi. Louis. That trading post for Indians They obeyed and returned to Galena. and hunters then passed from its pri- In the spring following, the "Black mal stage to a growing and important Hawk War" occurred in that vicinity, commercial center. tion being applied on the Ohio and his fellow-miners returned to their Mississippi brought settlers into south- claims on the west side of the river. western Illinois and northeastern Mis- Their stay, however, was of short dusouri, and prepared the way for the ration, for in the fall of that year settlement of Iowa.

worthy, resident of Galena, Ill., an forced by Colonel (afterwards Presienergetic pioneer of Welch descent dent) Zachary Taylor, commander of that inherited Puritan hardihood, and the Military Post at Prairie du Chien who, two years before being employed (Fort Crawford) accompanied by his by the United States Government, had son-in-law, Lieut. Jefferson Davis, exaccompanied General Henry Dodge rebel president. while negotiating the treaty with the Winnebago, Sac and Fox Indians at treaty went into effect and the whole Portage, Wisconsin, that secured to eastern portion of Iowa, being thrown the United States all northwestern open for settlement, became at once Illinois and southwestern Wisconsin, the theatre of the white man's entercrossed the Mississippi, at a point prise. Mr. Langworthy and his fellowafterward called Dunleith (now East miners, accompanied by about five Dubuque) in a canoe, swimming his hundred other adventurous pioneers, horse by his side, and, having obtained crossed the Mississippi, took possession permission for the space of three of their mining and homestead claims, weeks, from the Chief of the Indian made the first permanent settlevillage at that place, explored the ment and in the village of Dubuque, whole region of country lying between near the site of the present Female the Maguoketa and Turkey rivers.

In June of the next year (1830), ac- first school house in Iowa. companied by his brother Lucius (father of Oscar A. Langworthy, hard- ment, in 1833, settlers rushed into the wareman of Fonda, 1878 to 1883,) and territory along the Mississippi, and others, he again crossed the Mississippi the city of Dubuque and, with the consent of the Indians, resumed work in the lead mines of Julien Dubuque, that had not been worked, except by the Indians, from the time of his death in 1810.

The first act resembling legislation in Iowa was drawn up by Mr. James steady from that time. L. Langworthy at this time, and consisted of an agreement regulating the opened for settlement, the population claims of miners and the amount of of the territory numbered 10,315. Two labor necessary to hold a claim,

They continued to work successfully Steam naviga- and, at its close, Mr. Langworthy and they were again ordered from the west In June, 1829, James Lyon Lang- side of the river. This order was en-

> On June 1, 1833, the Rock Island Seminary, erected that same year, the

> On the opening of Iowa for settlewas first founded. Davenport, Burlington. Fort Madison and other cities along the Mississippi were planted, from which the new settlements spread westward and the growth of the Territory and State has been rapid and

> In 1836, three years after Iowa was years later the population had in-

58 PIONEER HISTORY OF POCAHONTAS COUNTY, IOWA.

creased to 22,850. In the census of Island. Dubuque was named as the 1840, seven years after the territory seat of justice of the former, while the was opened for settlement, the popu- county seat of the latter was left to be lation numbered 43,112. Six years designated by its own county court. later it numbered 96,088; in 1850, 192,- Burlington was selected as the seat of 204 and in 1860, 674,913.

westward, the people of the timber- 1835, in a log house on the hill on lot clad east had heard of the beauty and number 384. The laws of "Iowa counproductiveness of this prairie-land, ty (now of the State of Wisconsin) where a farm could be made in a sea- not locally inapplicable," were extendson with a yoke of oxen and a plow, and were coming in by thousands to enjoy the beauty of its broad land- the Territory of Michigan erected the scapes, the glory of its sunshine, the purity of its waters and the fertility of its acres. The fame of its wonderful natural meadows and the beauty and fertility of its prairies had spread not only over this country, but had crossed the seas, and the people of other countries, as well as the states in the east were crowding in to find homes in this richly inviting region of the prairie west.

PIONEER LEGISLATION.

The first official publication in which the name "Iowa" appeared was an act passed by the Legislative Council of the Territory of Michigan, October 9, 1829, forming the county of "Iowa" of the country south of the Wisconsin and Fox rivers in what is now the state of Wisconsin.*

The first act of legislation for Iowa was the third act passed at an extra session of the Sixth Legislative Council of the Territory of Michigan at Detroit, September 6, 1834, and entitled "An Act to lay off and organize counties west of the Mississippi River." This act created the counties of "Dubuque" and "Demoine"-each township consisting of one respectively Julien and named Flinthill-from the Territory in Iowa then open for settlement, known as the Black Hawk Purchase; the boundary between them being a line run- Foley, Thomas McNight. ning due west from the foot of Rock *Annals of Iowa, 1897, p. 224,

justice for Des Moines county and the The star of Empire was moving first court held there was in April, ed to the two counties thus organized.

> Although the Legislative Council of first two counties west of the Mississippi, September 6, 1834, and they were entitled to representation, no election of members to that body was held in the two Iowa counties that year, the first after settlement.

> When on the third day of July, 1836, the Territory of Wisconsin, including the Iowa District, came into existence with its organic act providing that all free white male citizens should be entitled to vote, for the first time in the history of this territory was the prerequisite of tax-paying omitted from the qualifications of voters. Hence the first time the people of this section elected their law makers a property qualification to vote was not required. "In no part of the whole country east of the western line of the state of Iowa, except in Iowa and Minnesota, has it been true that the people have always exercised the right of suffrage without the prepayment of some sort of a tax." In 1836, three members of the Legislative Council and twelve members of the House of Representatives of the territory of Wisconsin were chosen by the people of the counties of Dubuque and Des Moines. The names of those first elected were as follows:

County of Dubuque:-

COUNCIL—Thomas McCraney, John

House-Loring Wheeler, Hardin Nowlin, Hosea T, Camp, Peter Hill

THE TRANSITIONS FROM DISCOVERY TO STATEHOOD,

Engle and Patrick Quigley. County of Des Moines:-

Council—Jeremiah Smith, Jr., Joseph B. Teas, Arthur B. Inghram.

House—Isaac Leffler, Thomas Blair, John Box, George W. Teas, David R. Chance, Warren L. Jenkins and John Reynolds.

The first session of this body was held at Belmont, Iowa county, (now in Lafayette county, Wisconsin,) and continued from October 25th to December 9th, 1836. Peter Hill Engle, of Dubuque, was chosen Speaker of the House. Congress had provided for the division of the Territory of Wisconsin into three judicial districts and the Legislature at this session constituted the counties of Dubuque and Des Moines into the second district, to be presided over by Hon. David Irvin, one of the associate justices of the Supreme Court.

The first and most noted act of local legislation was "an act to incorporate the stock-holders of the Miners Bank of Dubuque," of date November 30. 1836. The history of this bank was fruitful of incidents in the politics of the subsequent Territory of Iowa. A full set of its notes may be seen framed in the Historical Society at Des Moines.

A second and important act was to provide for "constructing a public section was opened for settlement Duroad from Farmington, on the Des Moines river, through Burlington (Flint Hills), Wapello (Old Chief's Village) and Dubuque to the Ferry (now McGregor), opposite Prairie du in Iowa. It had for its motto "Truth Chien."

The third act divided the county of Des Moines into Lee, Des Moines, Henry, Louisa and Musquitine (Muscatine) counties, and from a strip on ed in Congress to divide the Territory the south part of Dubuque county organized the county of Cook (now itor, referring to this matter in an ar-Scott) and attached it to Musouitine. ticle entitled "A Vision," fancies that

legislature of Wisconsin was held at Legislature of the State of Iowa," will Burlington, now in Iowa, November commence its session. These words

6, 1837, and continued until January 20, 1838. Arthur B. Inghram was president of the Council and Isaac Leffier speaker of the House. At this session, Alexander McGregor appeared in place of Hosea T. Camp, deceased. A special session of the same Legislature was held at Burlington, June 11th to 25th, 1838, and Lucius H. Langworthy appeared in place of Mr. Mcgregor, who had resigned. The connection of the people west of the Mississippi with the Territory of Wisconsin terminated July 3d following, when the latter became a State and the former the Territory of Iowa.

TERRITORY NAMED.


In April, 1836, Lieut. A. M. Lea, of the United States Dragoons, published some "Notes on Wisconsin Territory, with a map," that consisted, however, of a sketch of the "Iowa District," a name he gave to the Black Hawk Purchase. In this little volume is found the following prophetic paragraph:

"Though this district may be considered, for a time, as forming a part of this Territory, yet the intelligent readers will have little difficulty in foreseeing that a separate government will soon be required for Iowa."

In three years from the time that buque had grown into a village of note and on May 11, 1836, John King, Esq., issued the first number of the Dubuque Visitor, the first newspaper published our guide-the public good our aim," and for its head-line "Dubuque Lead Mines, Wisconsin Territory."

About this time a bill was introducof Wisconsin, and a writer in the Vis-The second session of the territorial he hears in his slumbers the call, "The





THE UNIVERSITY OF IOWA. Established February 25, 1847, at lowa City.

served to direct public attention to tendent of Public Instruction was the name to be given to the new Ter- created and William Reynolds was apritory that was erected July 4, 1838, by pointed to that position, but on March the Act of Congress of June 12th, sep- 9th of the next year the office was arating from Wisconsin the territory abolished. west of the Mississippi.

TERRITORIAL LEGISLATION.

On November 6, 1837, Congress passed an act to divide the Territory of Wisconsin and to establish the territorial government of Iowa. This act was approved June 12th and went into effect July 4th, 1838. This act provided for an election that was held September 10, 1838, for a House of representatives, consisting of twenty-six members and a council of thirteen members.

The first territorial officers were appointed by President Van Buren, and were as follows:

GOVERNOR-Robert Lucas, of Ohio.

- SECRETARY OF THE TERRITORY-Wm. B. Conway.
- CHIEF JUSTICE-Charles Mason, of Burlington.
- Associate Justices-Thomas S. Wilson, of Dubuque, and Joseph Williams, of Pennsylvania.
- ATTORNEY GENERAL-M. Van Allen, of New York.
- MARSHAL OF THE TERRITORY-Francis Gehon, of Dubuque.

The first delegate to Congress elected by the people of the Territory was William W. Chapman.

that was elected on the same date was democratic.

January 25, 1836, Jesse M. Harrison, John S. David and John Claypole were chosen commissioners by the Legisla- 1st, following. It consisted of seventive Assembly to superintend the erec- ty-two members, representing twentytion of the penitentiary at Fort Madi- three counties. The boundaries of son.

January 18, 1839, Chauncey Swan, John Rolands and Robert Ralston present state of Minnesota and exwere appointed commissioners to lo- cluded a large triangular piece, emcate the seat of government at Iowa bracing more than the present coun-City.

Feb. 12, 1841, the office of Superin- in the northwest part of the state.

The Territory was represented in the 25th and 26th Congresses by Wm. W. Chapman and in the 27th, 28th and 29th by Augustus C. Dodge.

Soon after the organization of the Territory, the question of Statehood became one of discussion. In 1840, the Territorial Legislature passed an act that was approved July 31st, providing for taking the sense of the people on the question of calling a convention for the revision of the Constitution, but a majority of the people were opposed to calling the convention. February 16, 1842, an act was approved, providing for ascertaining by popular vote whether or not the people were in favor of a convention to frame a Constitution for a state government, and at the election, held August 1, 1842, the vote stood, for the convention 4,146; against, 6,868. Every one of the seventeen counties that voted gave a majority against it.

Two years later this subject was again agitated, and on February 16, 1844, an act was passed, providing for submitting the question at the township elections in April, following. At this election the people decided in favor of a convention by a large major-The complexion of the Legislature ity, the vote standing 7,221 for and 4,308 against.

> This first Constitutional convention met at Iowa City, Oct. 7, 1844, and continued in session until November the State, as proposed in this Constitution, included a large part of the ties of Lyon, O'Brien and Plymouth,

62PIONEER HISTORY OF POCAHONTAS COUNTY, IOWA.

was quite different, both on the north sin, and at Iowa City from December 6, and west; and at an election held in 1841, was by this constitution changed April, 1845, the people, on this ac- to Des Moines, Polk county, and the count, rejected the proposed Constitu- State University was permanently lotion. The Legislative Assembly soon cated at Iowa City. afterward passed an act, over Governor Chambers' veto, to resubmit the proposed constitution at an election held August, 1845, and it was again al government, 1838-1846, three men defeated.

January 17, 1846, the legislative assembly passed an act providing for an election, in April following, of delegates to another constitutional convention. This second convention met at Iowa City, May 4th to 19th, 1846, and consisted of 32 delegates, representing 32 counties. The constitution approved by this convention was ratified by the people at an election held August 3, 1846, when 9,492 votes were cast for it, and 9,036 against it. The first election of state officers was held October 26, following, pursuant to proclamation of Gov. James Clarke, when Ansel Briggs, of Jackson county, was elected Governor, (the first of the state); Elisha Cutler, Jr., Secretary of State; Joseph F. Farles, Auditor of Public Accounts and Morgan Reno, Treasurer.

These officers entered upon their respective duties in December following. This constitution was approved by congress, December 28, 1846, and the statehood of Iowa was recognized.

force until the year 1857, when a third constitutional convention was held at Iowa City, January 19th to March 5th. The constitution adopted by this convention was sanctioned by the people at an election held August 3d, following, when there were cast "for the constitution" 40,311 votes and "against it" 38,681. It went into effect September 3, 1857.

been at Burlington from November 6, highest and most lasting honor of our 1837, the date of the second session of whole people."

The boundary proposed by Congress the territorial legislature of Wiscon-

TERRITORIAL GOVERNORS.

During the eight years of Territoriserved as governors of the Territory, by the appointment of the President of the United States.

Robert Lucas, (1838-1841) of Ohio, who had twice filled the gubernatorial chair of that state, was the first governor. He proved to be a wise selection, and exercised the authority vested in him with good judgment and benefit to the future commonwealth. He established the temporary seat of Territorial government, at Burlington and convened in the Zion church there, the first legislature of Iowa, November 12, 1838. April 30, 1841, he issued a proclamation changing the capital from Burlington to Iowa City, and convening the legislature at that place, December 1, 1841. Iowa City thus became the permanent capital of the Territory and the temporary capital of the State.

After three years, Governor Lucas was succeeded by John Chambers, (1841–1845) of Kentucky, who had been aid-de-camp to General (President) Harrison, by whom he was appointed. This first constitution continued in He was succeeded by James Clarke, (1845-1846) of Pennsylvania, but at the time of his appointment, editor of the Territorial Gazette at Burlington.

No Territory ever boasted of a more worthy trio of Governors. "Simple and unostentatious in private life, as they were honest and patriotic in the discharge of their public duties, they gave Iowa the stamp of a pure character, and reared for themselves a The seat of government, which had monument of fame worthy of the

rapidly filled with a population of supreme judicial tribunal of the Terhardy, enterprising pioneers who, act-ritory sometimes held its sessions; ing upon their recommendations, as and here the regular terms of the discontained in their annual messages, laid broad and deep the foundations of a free government, of wholesome legislation and the institutions of enlightenment for which her sons have ever shown their warmest regard.

OLD ZION CHURCH. *

The first church built in Burlington was that known as "Old Zion," on the west side of Third, between Washington and Columbia streets. Other halls have witnessed more important and more tragic scenes, but we may look in vain for those which could they speak, would give a more varied history of what had transpired within them. Here was embodied, for several years, the legislative wisdom of the Territory of Iowa; the lower House paradoxically occupying the upper auditorium, and the upper House the lower one. From these halls in the "Old Zion" church of Burlington went forth those legislative edicts that for many a year ruled

* Iowa State Gazetteer, 171.

Under their wise rule the Territory this goodly land of Iowa. Here, the trict court were held for many successive years.

> Within these walls the Governor of the Territory met in friendly conference the representatives of some of his dissatisfied red children, to hear their complaints and at least to promise them redress-an easy and oft repeated remedy. Here the citizens listened to the eloquence of the untutored red man and were treated to the exhibition of the song and the wardance. The wild whoop of the savage, which had so often carried dismay and horror to many a stout heart, failed to make any impression upon the walls of "Old Zion," that looked upon these varied scenes with staid gravity, and seemed to be fully determined not to be surprised at any strange events that might transpire within them.


> "Now rose thy walls, "Old Zion," that have stood, The dread assault of wasting time and flood.

> Thou wast our Forum, scene of many asport, In Pleasure's drama and Ambition's court. Here, too, our village beauty rushed to see The motley Indian dance with savage glee."



64

PLONEER HISTORY OF POCAHONTAS COUNTY, IOWA.



VIII.

STATEHOOD, A HALF CENTURY'S GROWTH.

"Iowa, the affections of her people, like the rivers within her borders, flow to an inseparable union."-LIEUT. GOV. EASTMAN.

> "Midland where mighty torrents run With placid brow and modest mien, With bosom glowing to the sun, Sits the majestic prairie Queen. Imperial rivers kiss her feet, The free winds through her tresses blow, Her breath with unsown flowers is sweet, Her cheeks are flushed with morning's glow.

Grand in her beauty, what cares she For jeweled cliffs or rills of gold? For seats along the sounding sea, Or starried monuments of old? Her bands are strong, her fame secure, Her praise on lips whose praise is dear; Her heart, her hope and purpose pure, And God in all her landscapes near."

-BYERS.

IOWA'S GROWTH.



increased to 754,699, and of these about 70,000 were soldiers—a number nearly equal to one-tenth of the popu- excellent character of her people. lation, or one-half the voters of the state. In 1860, the population had increased to 1,194,020; in 1880 to 1,624,615; cated in relation to the territory of in 1890 to 1,911,896 and in 1895 to 2,058,- our nation; the eastern boundary is 069.

have passed since Iowa became a state, ern border about 1,500 miles from the have wrought great changes. Most of surf-beaten shores of the Pacific; from the improvements of earth, most of the northern line of the state to the the progress in the arts and sciences British possessions 400 miles inter-

OWA became a sep- tion have been wrought within the arate Territory with period of our state history. Time the capital at Bur- and space do not permit us to recount lington, in 1838, and the achievements in the political, inwas admitted into dustrial, financial, agricultural, methe Union in 1846, chanical, scientific, educational, religwith a population of 97,000. At the ious or moral world, save to note that close of the civil war this number had in all these Iowa has rendered her full measure of blessing; a fact due to the natural resources of the state and the

NATURAL RESOURCES.

The State of Iowa is centrally lonearly 1,000 miles from the Atlantic The half century and two years that tide at Plymouth Rock, and the westand most of the advance in civiliza- vene, and from our southern border to

the Gulf 760. It is located in fruitful usually steals upon the mind of the embrace of two of the mightiest rivers solitary wanderer in the wilderness; of the earth—the Mississippi and the for though he espies no habitation, Missouri-and is bounded on the north sees no human being and knows that and south by the two powerful and he is far away from every settlement growing states of Minnesota and Mis- of man, he can scarcely defend himsouri, respectively. The area of the self from believing that he is travelstate embraces 55,000 square miles of ing through a landscape embellished the most productive, well-watered, by human art. The flowers, so deliundulating and beautiful land that cate and elegant, that appear to be the sun enriches with its wealth of distributed over the prairie for mere heat and light in all its yearly journey. ornament, There is less waste and a larger pro- and groups of trees that seem to be portion of arable land in Iowa than arranged to enliven the landscape, probably in any equal area upon the render it so expressive that one can face of the earth.

"A position so central in the richest, freest and most powerful nation of modern times, central also in the vast system of river navigation connected with the great rivers that form its eastern and western boundaries, central that the principal and so lines of railway, binding ocean to ocean, cross its territory, must ever possess incalculable advantages in the security its location affords, the markets it assures, and the commercial advantages that must ever accrue to its citizens."

THE PRAIRIES.

Iowa has been known as the "Prairie State," because seven-eights of its surface was originally prairie or grass land. The charm of a prairie consists in its extension, its green, flowery carpet, its undulating surface and the skirt of forests whereby it is surrounded. A more pleasing view cannot be imagined than that presented in the spring of the year when the young grass has clothed the soil with a carpet of most delicate green and the rays of the sun, rising behind a distant elevation, are reflected by myriads of dew-drops. "The delightful aspect of the virgin prairie and the absence of that sombre awe inspired by forests, contribute to force away that sentiment of loneliness, that

and the groves scarcely prevent the impression invading the imagination, that the whole scene has been flung out and created for the satisfaction of the sentiment of beauty."*

The origin of the prairies has been the subject of considerable speculation and the question is probably not yet satisfactorily settled. The soil of the low prairies, in the bottoms along the courses of the larger rivers, is almost a pure silicious sand, different from that of the high prairies which consists of a sub-soil of argillaceous loam covered with rich, black vegetable mould, usually from one to two or more feet thick. This soil is very fertile, producing the greatest yield of the various crops cultivated in this latitude.

"Whatever the origin of the prairies may have been, we have the positive assurance that their present existence in Iowa and its immediate vicinity is not due to the influence of climate, the character or composition of the soil, nor to the character of any of the underlying formations. It now remains to say, without hesitation, that the real cause of the present existence of the prairies in Iowa is the prevalence of the annual fires. If these had been prevented fifty years ago Iowa would now be a timbered instead of a prairie

*Captain Basil Hall, an English traveler.

state."*

Her broad, treeless prairies have from been the glory of Iowa. In their nat- prairie. ural condition they were not vast marshes, or great breadths of barren rible blizzards and awful cyclones on clay, or sterile, unproductive sand, but as they have proved to be, the finest lands that ever awaited the plow to convert them into cultivated and productive farms. Iowa now ranks among the first of the states of the Union in the wonderful aggregate amount of food produced each year. This is not due to the extent of her area, for in this respect, she is twentieth in the list, but to the wonderful and uniform productiveness of her soil.

The fact that the prairies constituted so large a part of her area favored the rapid settlement of Iowa. The first settlers had known something of the slow, toilsome process of making farms with a mattock and axe, in heavily wooded sections. Going to now for the benefits and pleasures the "raw prairie" with a breaking plow and team, and turning the first furrow, probably one mile in length, without a rock, grub, tree or stump to hinder the plow, they very soon saw the great difference between making a farm on eastern wooded lands and the fertile prairies of Iowa. Infinite wisdom caused seven-eights of her surface to be prairie, that Iowa might the more easily and speedily be turned into a paradise.

settlers merely by the ease by which many of the pioneer settlers were poor they were turned into fine farm and thinly clad. Then there was homes, but the beauty of the views nothing to mark the traveled road in they afforded, the breadth and grand- the winters' snow storm, and the eur of the great natural meadows and traveler seeking to cross the broad pastures they offered and the ease of prairie, may have been in danger communication they provided between when such a storm overtook him, disneighbors and neighborhoods were al- tant from his home or a shelter. But so potent influences in inducing set- terrible, life destroying blizzards have tlers from the heavily wooded east. been of rare occurrence in the history In driving across them there was no of the state, while mild, beautiful,


*Charles A. White, State Geologist in 1868, Geology of Iowa, Vol. 1, 133.

Iowa farmer had use for a carriage hisfirst settlement on the

It has been said that there are ter-It is admitted these Iowa prairies. that there are storms in Iowa, just as there are terrible storms and blizzards in timber covered countries. There are tumults in Nature's domain in all regions, and men are helpless before Nature's forces in all places. Destructive tornadoes in Iowa, like destructive earthquakes in California are of but rare occurrence.

There have been severe winters in Iowa, but they have been few in its history. There may have been danger for pioneer settlers in journeying across Iowa prairies, from winter blizzards, in the past, but those dangers are now matters of history. Iowa winters on Iowa prairies are desirable they afford.

The prairies, yet beautiful, are not now as they were when the pioneer chased over them the agile deer and the fleeing elk. Their great breadths were then open commons with sloughs and streams unbridged. Fire in the fall swept off their summer vegetation and left naught to hold in place the falling snow. The settlers' cabins, built in grove or sheltered nook, were far apart. The great breadths "The prairies of Iowa did not invite of open prairie were houseless and climbing over stumps and logs. The healthful winters, giving months of delightful sunshine and smoothest possible roads for winter travel, have



Morrill Nall, one of the Buildings of the Agricultural College at Ames, Iowa,

It was named after Senator Morrill, who, on July 2, 1862, secured the passage of an act by the Congress of the United States, donating public lands to the several States and Territories for the establishment and support of State Agricultural Col-leges and Experiment Stations.

been common. Terrible prairie fires on the market and her manufactured may be read about in our history, but goods are steadily seeking customers. they will probably never more be seen. Her cornucopia is always full and

Our broad prairies, originally beautiful, have been made more grandly so by human handiwork, directed by cultured mind. They are now broad realms of finely improved, productive and enclosed farms. Good roads are common, and the streams and sloughs are bridged. Thrifty villages, thriving towns and cities have multiplied and the whole breadth of the country has been dotted with beautiful artificial groves and orchards. Now, everywhere over Iowa prairies there are human habitations, and the danger to a traveler in a winter blizzard has passed forever.

But with all this improvement and change made by human intelligence and industry, there are some things pertaining to the prairies of Lowa that are unchanged. The depth, richness and porousness of the soil, qualities that give it superior excellence for agricultural productiveness, are yet unchanged. Proper culture never diminishes but increases its productive power. The perennial streams coursing through these broad prairies, yet flow in the same channels cut deep into the earth, with the same, ever continuing, rapid current yielding untold advantages. The prairies of Iowa, no longer grand in their wild luxuriance, have been made more truly beautiful by the art and industry inspired by our christian civilization and will ever be renowned for their agricultural superiority. Beautiful, fertile and exuberantly productive, their possessors are truly a fortunate people." *

Iowa is coming to be more generally recognized as the Garden of Eden of all the world. She always has plenty and to spare. Her granaries are never empty, her stock-yards are constantly filled, her meats, fruits, vegetables and dairy products are always

flowa at the Columbian Exposition, 242,

on the market and her manufactured goods are steadily seeking customers. Her cornucopia is always full and there is no reason why her yeomanry should not be the happiest people on this sublunary sphere.

"Ah! grandly in her ample lap,

Are annual harvests heaped sublime, Earth bears not on her proudest map A fatter soil, a fairer clime. How sing her billowy seas of grain, How laugh her fruit on vine and tree, How glad her home in plenty's reign Where love is lord and worship, free."

No country now affords more graceful landscapes, when clothed in summer's green, or when its groves are dved in their autumn robes of silver and scarlet, gold and purple. Iowa landscapes are grandly beautiful, and the traveler sees a breadth of farmhouses beautiful in situation and surroundings. The great fields of growing grain, in their season, add beauty to the delighting panoramas, by every shade of green, covering the broad and billowy areas over which the eye extends. In the summer season great herds and flocks feed amid. blooming flowers and rich herbage, and add enchanting variety to the inviting picture.

RIVERS AND LAKES.

Iowa is a realm of beautiful rivers and smaller streams that for the most part flow in deep channels and with a swift current. The crest or summit forming the watershed between the waters of the Mississippi and the Missouri, extending from Dickinson south to Audubon, and thence southeast to Appanoose county, divides the rivers of the state into two systems. In the eastern system are the Upper Iowa, Turkey, Maquoketa, Wapsipinicon, Cedar, Iowa, Skunk and the Des Moines with its branches, the principal of which are South, Middle and North, the Raccoon with its branches, and the Boone. In the western system are found the Floyd, Rock, Little Sioux, Maple, Boyer, Nishnabotna,

70PIONEER HISTORY OF POCAHONTAS COUNTY, IOWA.

Nodaway, Platte, Grand and Chariton. strange people built these walls in the many of them furnish power for man- assures us "that when the vast iceufacturing purposes. Along their bergs or ponderous glaciers were excourses were many fine, natural groves erting their mighty forces in forming of timber that attracted the early set- the wonderful drift coverings of this tlers. All flow in fertile valleys bor- region, great numbers of boulders dered by sloping uplands, and are were borne by these forces from the sources of pleasure as well as utility north country, and being deposited and add beauty by giving variety to about these bodies of fresh water, the the their course.

The lakes of Iowa all lie in the central third of the northern half of the state upon its most elevated portion, where the watersheds are developed into broad tablelands, and are principally bodies of clear, pure water. None of them are large enough to be of value for commercial purposes, but in the hunting season they have been very inviting to the sportsman, since immense numbers of migrating waterfowls, consisting of geese, ducks, brants, swans, cranes, etc., have been accustomed to visit them annually; they have also furnished large quantities of fine fish. On the shores of many of them are beautiful groves of native timber, located in breadths that give a charm to the scenery and make them specially inviting to those seeking rest or health giving recreation.

Clear Lake, in Cerro Gordo county, and Storm Lake, in Buena Vista, are each about five miles in length and two in breadth. Large gatherings of people annually assemble in the capacious auditoriums, erected upon the banks of these charming and beautiful lakes, for Chautauquas, camp meetings, courses of lectures, musical conventions and other purposes.

that are called Wall Lake, from the exposed sections of the rocks or harstone walls that girt a portion of their dened clays. shores. They are located in Sac, Wright and Hamilton counties. Some a massive crystalline rock that is found have entertained the idea that a upon the surface in the northwest

These are mostly perennial, and prehistoric period; but the scientist luxuriant landscapes through forces of winter frosts and ice have lifted them, in the shallow portions of these lakes, and piled them in courses upon their shores."

> Spirit Lake and Lake Okoboji, in Dickinson county, are the two largest lakes in the state. They are located upon the summit of the great watershed of the state near the Minnesota line, and have become very popular summer resorts.

Serene and sweet and smiling as a bride, Nestles Okoboji on the green divide; The groves around it, the blue sky above, The summer sunshine bathing it in love; Fair as the lochs that lie in Scotia's glens, Worthy the praise that comes from poet's pen Its sparkling waters in the sunshine g'eam Full of the glamour of the sweetest dream.

MINERAL WEALTH, BUILDING ROCK.

Chas. R. Keyes, Assistant State Geologist, has very truly observed that "Iowa is so pre-eminently an agricultural state that usually her mineral resources are almost entirely overlooked. Yet, her geological features are none the less interesting scientifically and none the less important from an economic standpoint."

There is spread everywhere over the state a mantle of drift, the debris left by the retreat of the great ice sheets or glaciers, and this surface deposit is so deep that the older rocks are hidden from view throughout large areas except where the streams, cutting There are three lakes in the state their channels through the drift, have

The Sioux quartzite or red granite,

part of the state, is one of the most state is the north part of the great incompact and durable building rocks of terior coal field of the the northwest, and some of the lead- continent, and it includes about 20,000 ing churches and office buildings in square miles, located principally in the Sioux City, Omaha, Council Bluffs, south half of the state. The most Des Moines and other places have productive portion of this area is a been erected from this rock with very broad belt extending in a southeasterpleasing effect.

rock are found in the Trenton and Galena limestone formations. The former is a very compact rock of blueish tint, interesting to an observer on account of the large number and beau- to be considered as the mainspring of ty of the fossil remains enclosed in some of the strata and is widely distributed along the Mississippi and the eastern part of the state. The Galena limestone, a heavily bedded rock of brownish tint overlying the Trenton in the northeast part of the state, has proved the greatest source of wealth to Dubuque county where the principal quarries are located. The high bluffs at the city of Dubuque are of this rock. It contains no fossils, but is the formation in which the lead is found that has been so extensively and profitably mined since the days of Julien Dubuque. It makes a superior quality of lime, which is used, like the repulsive in its aspect, it is the emrock, for building purposes, no one as yet thinking of applying it to the land that attributed to the genii in orientas a fertilizer.


Other valuable rock formations are the Niagara limestone (upper Silurian) along Turkey river and the Mississippi south of it, massive dolomites, yellowish or brown in color; the Devonian limestone of Cedar Valley, which is highly charged with fossils of many kinds; the Montpelier limestone of the black casket, to await the coming, Muscatine county; the St. Louis lime- and serve the purposes of man. In the stone of southeastern and Nishna- process of formation it composed the botna sandstone of Iowa.

SOFT COAL.

Iowa the deposits of soft coal are the gantic salamanders and mail clad fishmost important. The coal area of the estimated monarchs of the animated

American ly direction from Fort Dodge to Keo-Abundant supplies of good building kuk, along the Valley of the Des Moines river. The coal in this belt is of excellent quality and the supply inexhaustible.

"Coal," says Newberry, "is entitled civilization. By the power developed in its combustion, all the wheels of industry are kept in motion, commerce is carried on with rapidity and certainty over all portions of the earth's surface, and the useful metals are brought from the deep caves in which they have hidden themselves, are purified and wrought to serve the purposes of man. By coal, night is, in one sense, converted into day, winter into summer, and the life of man, measured by its fruits, greatly prolonged. Wealth with all the comforts, the luxuries and triumphs it brings, is its gift. Though black, sooty and often bodiment of a power more potent than al tales. Its possession, is therefore, the highest material boon that can be craved by a community or nation. Coal is also not without its poetry. It has been formed under the stimulus of the sunshine of long past ages, and the light and power it holds are nothing else than such sunshine stored in southwestern tissues of those strange trees that lifted up their scaled trunks and waved their feathery foliage over the marshy shores of the carboniferous continent, Of all sources of mineral wealth in where not only no man was, but gi-



"Commend me to the barn-yard, and the corn-mou man."-ROBERT BURNS.

world." *

ance in the material advancement of our modern civilization coal must long rank first among the mineral resources to be desired in a country.

Being one of the prairie states, having a surface with no marked contrasts of altitude, and possessing a soil unrivaled in fertility by any country on the face of the earth, it has been customary to regard Iowa as a strictly agricultural province. Comparisons are made with sister states, and the fact is noted that as a producer of corn, oats and potatoes, Iowa stands first on the list, and second in the production of flax, barley and hay. The conclusion that Iowa is a great farming country is irresistible, and this is true.

It must not, however, be forgotten that Iowa has other resources as boundless as her agricultural productions-resources which half the nations of the globe would consider of priceless worth if they only possessed them-untold wealth that Nature has bestowed with lavish hand and that is destined to contribute to the onward progress of humanity. These are her mineral resources, the inherited possessions bound up in the coals, the clays and the metallic ores.

In the production of coal, Iowa ranks first among the states west of the Mississippi and fifth among the states of the Union. The only states surpassing Iowa in the annual production of coal are Pennsylvania, Illinois, Ohio and West Virginia.

England, the richest and most powerful of European countries, owes her high position almost entirely to her

*The coals of Iowa often contain iron pyrites and occasionally small flakes of lime or gypsum, along the line of fracture. The coal beds, almost without exception, are underlaid with a stratum of soft, while clay, which is excellent for the manufacture of fire brick. The roots of lepidodendrous are jusually found abundantly in this under clay.

manufactures, and from her little isle Filling a place of so great import- has extended her possessions around the globe. The area of England is about the same as that of Iowa and her coal fields approximately 10,000 square miles, which is the estimated extent of Iowa's coal bearing territory.

The coal fields of Germany embrace not more than 3,000 square miles, those of Belgium and France together only 2,500; Spain has about the same area of coal lands and other countries of Europe, less.

The coal fields of Iowa, therefore, are as extensive as those of the greatest of European nations, and several times greater than those of the other great nations of that continent.

IRON, ZINC, LEAD.

The production of iron in Iowa has not attracted public attention, owing to the fact that it is an industry as yet undeveloped. There is, however, a bed of excellent iron ore, of brown hematite, a short distance northeast of Waukon, in Allamakee county, that covers more than three hundred acres of land. This bed is found under a surface soil ranging from one to four feet in depth, is itself more than thirty feet in depth and is described as being "an almost solid mass of iron ore," of which hundreds of tons have already been mined. It has been estimated that 500 tons daily could be mined here for 100 years.

Zinc in the form of the sulphuret, has been found in very small quantities in the sub-carboniferous and lower coal measures of Wapello, Webster and several other counties. In the lead mines of Dubuque this ore is found both in the form of the carbonate and sulphuret, and quite extensive works have been recently erected in that city for the preparation of this metal for commerce.

The productive lead region of the Upper Mississippi occupies the larger portion of the territory along that river from the Apple river in Illinois,

northward to the Wisconsin river. ingfurnaces import it, in large quanti-The Mississippi runs near the west- ties for their work, from this state. ern edge of the district, but there is The silica or quartz sand found in a considerable area of productive ter- Clayton county is of exceeding fineness ritory on the west side of that river. and whiteness and is returned to us The mines in the vicinity of Dubuque, from Missouri manufactured into the on the west side of the river, are finest plate glass. among the most interesting and profitable of this region. They are found ment in manufactures. "The savage upon a belt about four miles in width, extending from Catfish creek in a northwesterly direction as far as the middle fork of the Little Maguoketa, in Dubuque county. This belt includes about fifteen square miles, and there is probably no district of equal extent in the Mississippi Valley that has produced so large an amount of ore. The ore is found in the vertical sheets or upright crevices of the galena the limestone formation forming high river bluffs of this section. The great softness and purity of the lead of this locality, attracted adventurers to this section many years before the territory of Iowa was opened for settlement, and has since secured for it a higher price than for the imported article.

SAND, CLAY AND GYPSUM.

Sand is an essential element in our industries. Many important mechanical and manufacturing operations demand its use. Although upon the prairies and other upland surfaces, there are no accumulations of it where it would impair the fertility of the soil, yet nature has provided numerous banks or deposits of sand for these purposes, along the shallows, shores and flood-plains, wherever the streams have cut their channels or valleys through the surface drift. These accumulations are of sufficient purity ishable material for business uses, for all practical purposes and, as the has been outgrown in this state. Our streams are numerous, furnish nearly cities and towns have their all the sand used in the state. The limits' and the erection of cheap, unbuilder, brick-maker and iron-moulder attractive, combustible structures in readily find sand suited to their re- our business centers is largely prohibspective needs, while the manufactur- ited. This wise provision encourages

Clay has come to be an essential elemay build his wigwam frame of poles and cover it with grass, skins or bark. The pioneer may build his cabin of logs or sod, but by industry and economy he soon provides the means for better things. The services of the brick-maker and mason are soon needed, openings invite the pottery and tile factory, and search is made for clays suitable for these manufactories."

The clavs of Iowa have been moved to their present positions by glacial action, and may be divided into the impure drift and those more or less pure; the latter having been softened and modified by exposure to the atmosphere and frost. Pure clay (silicate of alumina) alone, does not make good brick, and ordinarily the clay of no one spot contains the proper proportions of ingredients to insure the production of the best quality of brick, but ordinarily the ingredients that are lacking in the Iowa clavs may be obtained in the same vicinity. These clays are found near the surface, and there is no large part of the state destitute of the materials for the successful manufacture of good brick and tile.

"The day of building cheap, perishable shanties for residences and structures, of cheap, combustible and per-'fireers of glass, and proprietors of smelt- improved architecture and the use of